DUNDEE LOW EMISSION ZONE - INTEGRATED IMPACT ASSESSMENT





DUNDEE LOW EMISSION ZONE

DUNDEE LOW EMISSION ZONE - INTEGRATED IMPACT ASSESSMENT

IDENTIFICATION TABLE	
Client/Project owner	Dundee City Council
Project	Dundee Low Emission Zone
Type of document	Dundee Low Emission Zone - Integrated Impact Assessment
Type of document	Report
Date	23/09/2021
Reference number	GB01T19A08/210121
Number of pages	61

APPROVAL						
Version	Name		Position	Date	Modifications	
	Author	David Murtagh	Principal Consultant	09/09/2021		
1	Checked by	Boris Johansson	Director	16/09/2021	Draft for DCC Comment	
	Approved by	Boris Johansson	Director	16/09/2021		
	Author	David Murtagh	Principal Consultant	27/10/2021		
2	Checked by	Boris Johansson	Director	27/10/2021	Final Version	
	Approved by	Boris Johansson	Director 27/10/2021			

TABLE OF CONTENTS

EXECUI	TIVE SUMINIARY	5
1.	INTRODUCTION	6
1.1	PURPOSE OF THIS REPORT	6
1.2	HEALTH AND AIR POLLUTION	6
1.3	LOW EMISSION ZONES	6
1.4	NATIONAL LOW EMISSION FRAMEWORK	7
1.5	INTEGRATED IMPACT ASSESSMENT	7
2.	A LOW EMISSION ZONE FOR DUNDEE	8
2.1	Background	8
2.2	LEGISLATIVE FRAMEWORK AND OPERATION OF A LEZ	8
2.3	POLICY CONTEXT	10
2.4	OBJECTIVES OF DUNDEE'S LEZ	12
2.5	IDENTIFICATION OF DUNDEE'S PREFERRED LEZ OPTION	12
2.6	FINAL LEZ FOR DUNDEE	14
2.7	CONSULTATION AND ENGAGEMENT ON DUNDEE'S LEZ	16
3.	METHODOLOGY AND APPROACH TO IIA	21
3.1	Introduction	21
3.2	OVERALL APPROACH	21
3.3	Main guidance – NHS Lothian IIA	21
4.	IMPACT BY POPULATION GROUPS	23
4.1	Introduction	23
4.2	OVERVIEW OF DUNDEE'S POPULATION CHARACTERISTICS	23
4.3	NUMBER OF VEHICLES AFFECTED BY THE LEZ	27
4.4	DUNDEE CITY CENTRE BUSINESSES AND ECONOMY	32
4.5	ANTICIPATED IMPROVEMENTS TO AIR QUALITY AND THE ENVIRONMENT	33
4.6	DIFFERENTIAL IMPACTS BY POPULATION GROUPS	38
5.	IMPACT BY IIA OBJECTIVES	44
5.1	INTRODUCTION	44
6.	MITIGATION	57
6.1	Introduction	57
6.2	EXEMPTIONS	57
6.3	FUNDING	57
7.	SUMMARY AND CONCLUSIONS	60
7.1	SUMMARY OF IMPACTS	60
7.2	CONCLUSIONS	61

LIST OF FIGURES

Figure 2.1: Inner Ring Road LEZ for Dundee	14
Figure 2.2 : Dundee LEZ Option Area	15
Figure 4.1: Output Areas Census 2011 (Source: Census 2011)	25
Figure 4.2: SIMD 2020 Data Zones fully or partially inside Dundee's LEZ area	26
Figure 4.3 : SIMD 2020 20% Most Deprived Areas in Dundee (Source: DCC)	26
Figure 4.4 : Number of Enterprises by sector and size in Dundee (2020 Nomis)	33
Figure 4.5 : 2019 Annual Mean Concentrations of NO ₂ greater than 36 μg/m3	35
Figure 4.6: NO2 Concentrations in Dundee city centre without LEZ	36
Figure 4.7: NO2 Concentrations in Dundee city centre with proposed LEZ	37
LIST OF TABLES	
Table 2.1 . National LE7 Evamentions	_
Table 2.1: National LEZ Exemptions Table 2.3: Proposed populty charge structure for a non-compliant, non-exemptive higher in a LEZ.	9
Table 2.2 : Proposed penalty charge structure for a non-compliant, non-exempt vehicles in a LEZ Table 2.3 : Air Pollutant Limits and Guidelines	10
	11
Table 2.4: List of Stakeholder contacted by DCC and record of response	17
Table 2.5 : Dundee LEZ Stakeholder Workshops 2021	18
Table 3.1: IIA Objectives	22
Table 4.1: Number of vehicles by fuel and Euro standard registered by ANPR cameras (2018)	28
Table 4.2 : Percentage of vehicles by fuel and Euro standard registered by ANPR cameras (2018)	28
Table 4.3 : Number of non-compliant vehicles entering the LEZ area in 2018	29
Table 4.4: Projected number of non-compliant vehicles entering the LEZ area in 2024	29
Table 4.5 : Number of enterprises by size in Dundee	32
Table 4.6 : Impacts by Population Group	39
Table 5.1 : Summary of IIA Impacts	45

EXECUTIVE SUMMARY

The Programme for Government (PfG) 2018 committed to the introduction of Low Emission Zones (LEZs) into Scotland's four biggest cities between 2018 and 2020 and into Air Quality Management Areas by 2023. This programme has been amended as a result of the COVID-19 pandemic, with the indicative timetable now aiming to introduce LEZs into the four cities between February to May 2022.

How might Dundee be affected by a LEZ?

The LEZ has the potential to cause a range of positive and negative impacts, from improving health of society to potentially reducing access to the city centre for those who rely on private vehicle transport. The most significant impact of the LEZ will be the improvement in air quality and the resulting health benefits, benefitting residents, visitors and workers. The LEZ also has a potential positive health impact through encouraging the use of active travel and public transport for certain trips and changing existing travel behaviours.

Given the focus of the IIA to look at how certain protected groups are potentially differentially affected, there are instances where the LEZ could disproportionately affect some groups in society. For example, those who have a diminished ability to upgrade to a compliant vehicle due to low income (including people on benefits, single parents, or disabled people). Those on lower incomes may experience reduced access to locations and in turn the goods, services, or employment opportunities available to them. Community transport providers that rely on cars and minibuses that may be subject to LEZ restrictions, therefore the services they provide to a range of protected groups (such as youth groups and those receiving care) may be affected. Mitigation can reduce these potential impacts. For example, the LEZ Support Fund, retrofitting schemes, and exemptions outlined in the LEZ Regulations all look to reduce any negative impacts of the proposed LEZ scheme.

It is estimated that by 2024 there will be approximately 3,000 daily non-compliant vehicles in Dundee's city centre area, around 12% of the total. While it is possible to estimate the total costs associated with upgrading this number of vehicles to compliant vehicle types, the expected impact of the LEZ in Dundee means a much smaller number of drivers of non-compliant vehicles will choose to upgrade their vehicles. It is anticipated that drivers of non-compliant cars will generally adjust their journey rather than replace their vehicles for a compliant model and utilise alternative parking locations or potentially change mode. The cost to comply with the LEZ for these drivers is considered relatively similar to a city without a LEZ, though there will be a cost associated with any additional time taken to complete their journey. HGVs and taxis are expected to naturally upgrade by 2024 such that the impact is minimal. The bus fleet is upgrading a quicker pace in anticipation of forthcoming LEZ restrictions but this investment is offset to some degree with retrofit funding available. LGV drivers, particularly those driven by individuals or small businesses (rather than larger logistics companies) face the prospect of having to upgrade their vehicles to continue their business needs inside the LEZ and these drivers represent the group most at risk of incurring costs to comply with the LEZ. However, funding opportunities for micro-businesses will mitigate against much of the impact on this particular group. On the whole therefore, the total number of vehicles required to upgrade is anticipated to be very small in comparison to the total number of trips entering the LEZ on a daily basis and with the provision of funding through the Low Emission Support Fund and the national exemptions for certain vehicles and users, the cost of compliance in Dundee is likely to be relatively small against the benefits the LEZ will bring.

What insights were gained through the analysis?

The IIA shows that protected members of society can be impacted by the LEZ in subtle ways that, although small in magnitude relative to the overall health benefits of the LEZ, can be removed or mitigated through considerate decision making at a national and local level.

1. INTRODUCTION

1.1 Purpose of this report

- 1.1.1 This report will inform the design of Dundee's Low Emission Zone (LEZ) by presenting potential impacts arising from its introduction. A LEZ in the city will restrict non-compliant vehicles from entering a defined area in the city centre and this report considers a range of consequential impacts including access, health, and financial. The analysis builds on a on the ongoing National Low Emission Framework (NLEF) appraisal, of which this Integrated Impact Assessment (IIA) is part and incorporates findings from public and stakeholder engagement undertaken by SYSTRA/Dundee City Council (DCC) and Transport Scotland.
- 1.1.2 Both quantitative and qualitative research approaches were adopted to identify the potential impacts of the scheme. A wide range of data sets have been analysed to inform the impacts analysis including from The Scottish Government, Transport Scotland, The Department for Transport, Dundee City Council and the Office for National Statistics. Where quantitative data was unavailable or limited, and to provide more detailed insights into specific issues, consultation with business owners, business and trade representative organisations, transport operators and community interest groups was undertaken as part of the NLEF process. The report also accessed a Scottish wide survey of businesses and people conducted by Transport Scotland to elicit their views on LEZs.
- 1.1.3 The report is structured as follows [update to final report]:
 - O Chapter 1 sets the context of this IIA.
 - O Chapter 2 provides detailed background on policy, Dundee's LEZ, and related projects.
 - O Chapter 3 presents the methodology of the IIA.
 - Chapter 4 summaries the expected impact of the LEZ on IIA population groups
 - O Chapter 5 summarises the IIA findings against the IIA objectives.
 - Chapter 6 details mitigation that may be used to reduce the potential negative impacts of the LEZ.

1.2 Health and air pollution

- 1.2.1 Pollutants caused by vehicle emissions are largely invisible, but these gases and particulates can be hazardous to human health. A recent review (2019) highlights a growing body of scientific evidence which links higher levels of air pollution with increased ill health. Particularly at risk are the very young, older people/pensioners and those with pre-existing health conditions and illnesses such as asthma. Dundee City Council produce annual Local Air Quality Management (LAQM) reports that track the progress of the Air Quality Action Plan (AQAP) in Dundee and interventions that effect air quality over time. Despite improvements in air quality since the introduction of the AQAP, there remain several locations in the Air Quality Management Area (AQMA) where exceedances of emissions exist and where the Air Quality Standards (AQS) are not being met.
- 1.2.2 A LEZ is therefore being introduced in the city to accelerate Dundee's required compliance with the AQS.

1.3 Low Emission Zones

1.3.1 LEZs are a Scottish Government policy response to aforementioned air pollution issues. They are areas where only vehicles of a certain emissions standard are allowed to enter/exit/operate within thereby reducing the use of more polluting vehicles. The potential benefit comes from the reduction in emissions associated with vehicles and resulting increase in health outcomes. LEZs may also encourage modal shift away from

private cars to public transport and active travel with the potential for fewer vehicles overall to enter/exit/operate within the zone.

- 1.3.2 Low Emission Zones are included in the <u>Transport (Scotland) Act 2019</u> which received Royal Assent in November 2019. The Act provides the legislative framework for Scottish local authorities to design, establish and operate nationally consistent LEZs. It allows the Scottish Government to set consistent national standards for a number of key aspects including emissions, penalties, exemptions and parameters for grace periods. Local authorities now have the powers to create, enforce, operate or revoke a LEZ in their areas and to design the shape, size and vehicle scope of their low emission zone.
- 1.3.3 The accompanying LEZ Regulations were laid in Parliament in January 2021, thereby allowing Scottish Ministers to set nationally consistent standards (Regulations) on LEZ matters specified in the Act (e.g. emission standards, penalties and exemptions, statutory consultees). There are two sets of regulations for LEZs in Scotland. The Low Emission Zones (Emission Standards, Exemptions and Enforcement) (Scotland) Regulations 2021 cover the topics of emission standards, exemptions, penalty charge rates, and enforcement. The Low Emission Zones (Scotland) Regulations 2021 cover the topics of consultation, publication and representations, examinations, approved devices, accounts and amending or revoking LEZs.

1.4 National Low Emission Framework

- 1.4.1 An assessment and appraisal process to inform the size and scope of Dundee's LEZ follows the National Low Emission Framework (NLEF) guidance. The NLEF is "an air quality-focused, evidence-based appraisal process developed to help local authorities consider transport related actions to improve local air quality, where transport is identified as the key contributor to air quality problems" (NLEF, 2019).
- 1.4.2 NLEF has allowed DCC to:
 - build an evidence base to assist in the appraisal of Dundee's LEZ
 - o identify the objectives of the LEZ
 - o identify a range of LEZ options for stakeholder and public consultation
 - develop a robust and detailed traffic and emissions model testing programme to assess the impacts of the LEZ options
 - o identify the preferred LEZ for Dundee

1.5 Integrated Impact Assessment

- 1.5.1 This report is an Integrated Impact Assessment (IIA) following NHS Lothian's guidance (in line with the IIAs undertaken for the LEZ proposals for Edinburgh, Aberdeen and Glasgow) to identify the potential differential effects on different groups as a result of the introduction of a LEZ in Dundee, as stipulated in the NLEF guidance.
- 1.5.2 The IIA method was chosen due to the overlapping nature of the assessment, where the IIA consists of a combined framework of the following assessments:
 - Equality Impact Assessment (EqIA)
 - O Child Rights and Wellbeing Impact Assessment (CRWIA)
 - The Fairer Scotland Duty (FSD)
- 1.5.3 Full detail on the IIA process and methodology can be found Chapter 3.

2. A LOW EMISSION ZONE FOR DUNDEE

2.1 Background

- 2.1.1 The Environment Act 1995 requires all local authorities in the UK the statutory duty to undertake an air quality assessment within their area and determine whether they are likely to meet the air quality objectives for a number of pollutants. The process of review and assessment of air quality undertaken by local authorities is set out under the Local Air Quality Management (LAQM) regime.
- 2.1.2 Where the results of the review and assessment process highlight problems in meeting the objectives for air quality, the authority is required to declare an Air Quality Management Area (AQMA). Following the declaration of an AQMA, the local authority is then required to produce an <u>Air Quality Action Plan</u> (AQAP) which sets out measures that the local authority will implement to work towards to achieve air quality objectives.
- 2.1.3 In 2006 Dundee City Council (DCC) declared the whole of DCC local authority area as an AQMA for the NO₂ annual mean objective. In 2010, DCC amended the initial AQMA to include the annual mean objective for PM₁₀. Following the declaration of the AQMA, DCC published an Air Quality Action Plan (AQAP) in January 2011.
- 2.1.4 The AQAP provide the mechanism by which local authorities, in collaboration with national agencies and others, will state their intentions for working towards the air quality objectives using the powers they have available. DCC's AQAP includes a series of measures that they will introduce in pursuit of the Air Quality Standards (AQS). The principal aim of the AQAP is to minimise the effects of air pollution on human health within the local authority area using all reasonable measures, within reasonable time frames, and by working towards achieving the AQS.
- 2.1.5 Despite improvements in air quality since the introduction of the AQAP, there remain several locations in the AQMA where exceedances of emissions exist and where the AQS are not being met. The number of exceedances of the NO₂ annual mean objective has decreased from 16 in 2018 to 10 in 2019. The 2020 Air Quality Annual Progress Report (APR) for Dundee City Council, contains the latest (2019) information on air quality in Dundee.
- 2.1.6 In September 2017, the Scottish Government, in their <u>Programme for Government</u>, committed to the introduction of Low Emission Zones (LEZs) into Scotland's four biggest cities (Glasgow, Edinburgh, Aberdeen and Dundee). At the time of writing each city is required to have declared their LEZ by February May 2022. The LEZ is being introduced to accelerate the required compliance with the AQS.
- 2.1.7 A LEZ is a scheme under which individuals driving vehicles which fail to meet specified emission standards will be prohibited from driving those vehicles in contravention of the terms of the scheme as proposed by a local authority within a designated geographical area.

2.2 Legislative Framework and Operation of a LEZ

2.2.1 The Transport (Scotland) Act 2019 section 6(4)(a) provides the powers to specify LEZ emission standards for vehicles in the Regulations and allows all Scottish LEZs operate to a consistent national level. A person may not drive a vehicle on a road within a LEZ unless that vehicle meets the specified emission standard. Vehicles that fail to comply with the LEZ emission standard will be subject to LEZ enforcement measures once any LEZ grace period has ended. The LEZ emission standards are:

- Euro VI emission standards for buses, coaches and heavy good vehicles with diesel engines, with retrofitted vehicles to this standard also being acceptable (Euro VI vehicle registrations from 2013
- Minibuses, large vans, taxi's and cars are set at the Euro 6 for diesel and Euro 4 for petrol vehicles (Euro 6 diesel vehicle registrations in 2015, Euro 4 petrol vehicles in 2006).
- 2.2.2 Section 6(4)(a) of the Transport (Scotland) Act 2019 enables exemptions to be set consistently across Scotland. DCC will have no ability to vary or choose from the national LEZ exemptions listed in Regulation 3 of the LEZ Regulations and outlined in Table 2.1. DCC are therefore required to operate their LEZ in compliance with the exemption list, so that there is national consistency in its application.

Table 2.1: National LEZ Exemptions

Vehicle type of classification	Description		
Emergency Vehicles	For or in connection with the exercise of any function of:		
	the Scottish Ambulance Service,		
	the Scottish Fire and Rescue Service,		
	Her Majesty's Coastguard, and		
	the National Crime Agency.		
Military Vehicles	Vehicles belonging to any of Her Majesty's forces; or used for the		
	purposes of any of those forces		
Vehicles of Historic Interest	Vehicles which are 30 years old or older, are no longer in production		
	and historically preserved or maintained		
Vehicles for Disabled Persons	Vehicles registered with a 'disabled' or 'disabled passenger vehicles'		
	tax class		
	Vehicles being used for the purposes of the 'Blue Badge Scheme'.		
Showman Vehicles	Highly specialised vehicles used for the purposes of travelling		
	showmen, where the vehicle is used during the performance, used		
	for the purpose of providing the performance or used for carrying		
	performance equipment.		

- 2.2.3 The Transport (Scotland) Act 2019 requires a LEZ to specify a grace period before penalty enforcement of the scheme. Section 15 details the scope and time-limits of the grace period. The grace period applicable to non-residents must expire:
 - o not less than 1 year after it (LEZ declaration) begins, and
 - o not more than 4 years after it begins.
- 2.2.4 The grace period applicable to residents (whose registered address is inside the zone) must expire not more than 2 years after the expiry of the grace period applicable to non-residents.
- 2.2.5 Section 6(4)(a) of the Transport (Scotland) Act 2019 enables penalty charges to be set, based on the vehicle class, and sets out the circumstances in which penalty charges can be subject to a discount or surcharges or to escalate the penalties over time. The LEZ Regulation 4 and Schedule 4 has set 'tiers' of penalties based on a pre-set number of Penalty Charge Notices (PCN's) being issued. The tier structure is outlined in Table 2.2

Table 2.2: Proposed penalty charge structure for a non-compliant, non-exempt vehicles in a LEZ

Vehicle Category / Tier	Tier					
verlicle Category / Tier	1	2	3	4	5	
Car, Taxi and Private Hire	£60	£120	£240	£480	£480	
Minibus	£60	£120	£240	£480	£960	
Light goods vehicles	£60	£120	£240	£480	£480	
Bus or Coach	£60	£120	£240	£480	£960	
Heavy goods vehicles	£60	£120	£240	£480	£960	
Motorcycle or Mopeds	£60	£120	£240	£480	£480	
Special purpose vehicles	£60	£120	£240	£480	£480	

2.2.6 Section 8 of the Transport (Scotland) Act 2019 also enables the enforcement of LEZ schemes. The LEZ will be enforced through Automatic Number Plate Recognition (ANPR) cameras with the LEZ Regulations Schedule 6 detailing the approved devices.

2.3 Policy Context

- 2.3.1 A full policy review has been undertaken in the NLEF Stage 1 Report (*Dundee Low Emission Zone, National Low Emission Framework Stage 1 Report, SYSTRA 2019*). The policy review first set the context of the legislative framework for introducing a LEZ in Dundee, providing background on where LEZ fits in the legislative landscape. This was followed with a detailed review of National, Regional and Local plans, policies and strategies to ensure cognisance is taken of those that may help shape a LEZ in Dundee or in turn, be impacted by the introduction of a LEZ.
- 2.3.2 Activities relating to monitoring and management of air quality in Scotland are primarily driven by European (EU) legislation (at the time of writing) and implemented to UK and Scottish air quality policy. A summary of the legal air pollutant limits and guidelines in Scottish law is detailed in Table 2.3, with local authorities responsible for achieving these objectives.

Table 2.3: Air Pollutant Limits and Guidelines

Pollutant	Air Quality Objective			
Pollutarit	Concentration	Measured as		
Nitrogen Dioxide (NO2)	$200~\mu g/m^3$ (not to be exceeded more than 10 times a year)	1-hour mean		
THE OSCIL DIOXIGE (NO2)	40 μg/m³	Annual mean		
Coarse Particulate Matter (PM10)	$50 \mu g/m^3$ (not to be exceeded more than 7 times a year)	24-hour mean		
coarse rantealate matter (FM10)	18 μg/m³	Annual mean		
Fine Particulate Matter (PM2.5)	10 μg/m³	Annual mean		
	350 μg/m³ (not to be exceeded more than 24 times a year)	1-hour mean		
Sulphur Dioxide (S02)	125 $\mu g/m^3$ (not to be exceeded more than 3 times a year)	24-hour mean		
	$266 \ \mu g/m^3$ (not to be exceeded more than 35 times a year)	15 minute mean		
Benzene	3.25 μg/m³	Running annual mean		
1,3 Butadiene	2.25 μg/m³	Running annual mean		
Carbon Monoxide (CO)	10.0 mg m ³	Running 8-hour mean		
Lead	0.25 μg/m³	Annual mean		

- 2.3.3 There are also many related national, regional and local policies and strategies that can influence and be influenced by, the delivery of Dundee's Low Emission Zone. Many of these policies and strategies are focused on transportation issues, and may help contribute to overall improvements in air quality in the Dundee City AQMA. Similarly, it is crucial that local plans and policies (e.g. Development Plans, Economic Strategies) are informed by the LEZ to ensure they continue to drive improvements in air quality.
- 2.3.4 The detailed legislation, policies and plans reviewed in the NLEF Stage 1 Report are listed below. Firstly, the key policy and legislative drivers for Low Emission Zones are:
 - Transport (Scotland) Act 2019t;
 - O Cleaner Air for Scotland The Road to a Healthier Future (CAFS)
 - The Environment Act 1995: Part IV
- 2.3.5 The wider legislative and policy that influence or can be influenced by a LEZ in Dundee:
 - EU, UK and Scottish Air Quality Legislation
 - The Ambient Air Quality and Cleaner Air for Europe (CAFE) Directive (2008/50/EC)
 - 2013 Clean Air Programme for Europe (COM(2013)918)
 - 2016 National Emissions Ceiling Directive (2016/2284/EU)
 - The Environment Act 1995: Part IV
 - The Air Quality Strategy for England, Scotland, Wales and Northern Ireland
 - Air Quality Standards (Scotland) Regulations 2010
 - Air Quality (Scotland) Regulations 2000
 - Air Quality (Scotland) Amendment Regulations 2002
 - Air Quality (Scotland) Amendment Regulations 2016
 - Cleaner Air for Scotland The Road to a Healthier Future (CAFS)
 - National Low Emission Framework (NLEF)
 - National Plans, Policies and Strategies

- National Planning Framework 3 (NPF3)
- National Transport Strategy 2 (NTS2)
- Strategic Transport Projects Review (STPR)
- Regional Plans and Polices
 - Strategic Development Plan 2012-2032 (TAYPlan)
 - TACTRAN Regional Transport Strategy (2015–2036 Refresh)
 - <u>Tay Cities Regional Economic Strategy 2019-2039</u>
 - Tay Cities Deal Proposal
- Local Plans and Policies and Projects
 - City Plan for Dundee 2017 2026
 - Dundee Local Development Plan
 - Dundee Cycle Strategy
 - Tay Cities Regional Transport Model
 - Dundee City Microsimulation Model

2.4 Objectives of Dundee's LEZ

- 2.4.1 The objectives for Dundee's Low Emission Zone were accepted at the Dundee City Council Community Safety & Public Protection Committee meeting on June 3 2019 and updated at the same committee on February 24 2020.
- 2.4.2 They are that Dundee's Low Emission Zone will:

Protect public health through improving air quality in Dundee and achieving air quality compliance for NO₂, PM₁₀ and PM₂₋₅

Develop an environment that helps promote more active and sustainable travel choices in Dundee and contributes to meeting emission reduction targets set out in Part 1 of the Climate Change (Scotland) Act 2009.

Contribute to the ongoing transformational change in Dundee and help promote the city as an inclusive and desirable place to live, invest, visit and learn

2.5 Identification of Dundee's preferred LEZ Option

- 2.5.1 In line with the Transport Scotland Act and associated Regulations and Guidance, it is proposed that:
 - O low emission zone entry will be based on the Euro emission engine classification
 - low emission zones operate continuously, 24 hours a day, seven days a week, all yearround enforcement will utilise Automatic Number Plate
 - Recognition (ANPR) cameras, linked to a national vehicle licencing database, will
 monitor vehicles entering a low emission zone to detect vehicles which do not comply
 with the minimum Euro emission standards
 - low emission zones will be based on a penalty notice approach to discourage noncompliant vehicles from entering the zone
 - the design, implementation and operation of low emission zones will involve grace periods to allow commercial fleet operators and private vehicle owners time to prepare
 - exemptions will be specified in regulations such as the ability for a local authority to allow time limited local exemptions for up to 12 months
 - local authorities publish a report annually on the effectiveness of low emission zones.

- 2.5.2 SYSTRA, on behalf of Dundee City Council, has followed the <u>National Low Emission</u>

 Framework (NLEF) guidance to build an evidence base to inform the development of the
 LEZ and to undertake a structured LEZ option appraisal process to identify LEZ options
 that best satisfy the LEZ objectives.
- 2.5.3 The NLEF guidance, published in January 2019, states that NLEF is an air quality-focused, evidence-based appraisal process developed to help local authorities consider transport related actions to improve local air quality, where transport is identified as the key contributor to air quality problems (NLEF, 2019).
- 2.5.4 The guidance states that the aim of the NLEF is to improve local air quality in areas where Scottish Air Quality Objectives (AQOs) are exceeded, or likely to be exceeded, and transport is identified as the key contributor. Local authorities that have declared AQMAs should have regard to the NLEF when developing their air quality action plans and Low Emission Zones.
- 2.5.5 The NLEF appraisal process provides a consistent approach that can be applied across Scotland to inform decisions on transport-related actions to improve local air quality. It is designed to support local authorities in considering transport-related issues in the context of local air quality management and help develop evidence to support consideration of the introduction of an LEZ as an appropriate option to improve air quality.
- 2.5.6 The NLEF Stage 1 Report (*Dundee Low Emission Zone, National Low Emission Framework Stage 1 Report, SYSTRA 2019*) detailed the review of Dundee's Local Air Quality Management and presented an evidence base to assist in the appraisal and implementation of Dundee's LEZ through the Stage 2 Assessment process.
- 2.5.7 A first Interim NLEF Stage 2 Assessment Report (Dundee Low Emission Zone, National Low Emission Framework Interim Stage 2 Report, SYSTRA 2019) was completed in September 2019 and detailed the identification of the LEZ objectives and the preferred LEZ options to be presented for consultation and detailed testing through local traffic and air quality models. The report summarised the high level scenario testing undertaken using SEPA's National Modelling Framework (NMF) Dundee City Air Quality Model to inform the LEZ option generation and development process. The NMF results showed that:
 - Ensuring all buses meet Euro VI standard bring the largest reduction in modelled NO₂ of any change to a single type of vehicle and should be included in any LEZ option for Dundee
 - The inclusion of Euro 6 standard diesel cars (in addition to buses) to a city wide LEZ would allow all key locations of exceedances to fall within air quality standards although a city centre only LEZ does not ensure city wide compliance
 - HGVs, LGVs (both Euro VI) and petrol cars (Euro 4) do not bring sufficient benefit on their own to be considered individually for a LEZ, but do bring some further pollution benefits to a LEZ which includes buses and diesel cars
- 2.5.8 The LEZ Objectives and NMF results informed a LEZ option generation and development process. An unconstrained LEZ option generation exercise identified 40 possible LEZ options of varying size and vehicle compliance. High level sifting and option appraisal against the LEZ objectives and feasibility, affordability and public acceptability criteria concluded there to be 8 emerging LEZ Options.
- 2.5.9 Detailed analysis of these emerging LEZ options was undertaken and concluded that two options and their identified variants should be recommended for wider public and stakeholder consultation. The LEZ Options for Consultation were:
 - LEZ Option 1A Inner Ring Road Bus Only (including bus station)
 - LEZ Option 1B Inner Ring Road Bus Only (excluding bus station)
 - LEZ Option 2A Inner Ring Road All Vehicles (including all car parks)

- LEZ Option 2B Inner Ring Road All Vehicles (excluding Bell Street and West Marketgait NCP car parks)
- LEZ Option 2C Inner Ring Road All Vehicles (excluding Bell Street, West Marketgait NCP and Wellgate car parks)
- 2.5.10 The option generation exercise identified the area inside Dundee's inner ring road as the most viable area for a LEZ and this is shown in Figure 2.1. The 5 options listed above are slight variants of this area and/or include different proposed vehicle restrictions.

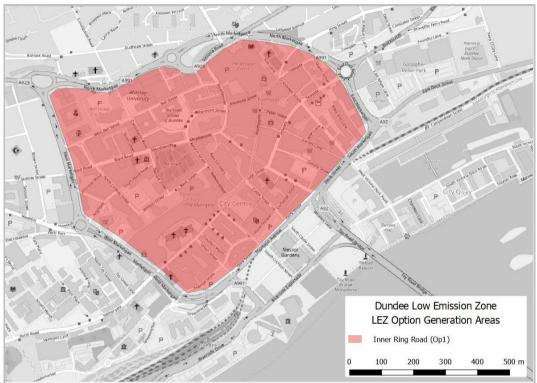


Figure 2.1: Inner Ring Road LEZ for Dundee

- 2.5.11 Following publication of the first interim NLEF Stage 2 Report and on instruction from DCC's Community Safety & Public Protection Committee, SYSTRA and DCC undertook a 6 week public and stakeholder consultation exercise in Autumn 2019. The results from consultation informed the final LEZ option for Dundee along with detailed traffic microsimulation modelling and traffic emissions modelling.
- 2.5.12 A second interim NLEF Stage 2 Report (Dundee Low Emission Zone, National Low Emission Framework Interim Stage 2 Report, SYSTRA 2021) was published in May 2021 and, through analysis of consultation findings and outcomes from the traffic and emissions modelling, it identified the final proposed LEZ for the city, as outlined below.

2.6 Final LEZ for Dundee

- 2.6.1 The final Dundee LEZ Option incorporates the area inside the A991 inner ring road, excluding Bell Street car park, West Marketgait NCP car park and Wellgate Centre car park.
- 2.6.2 A detailed drawing of the final Dundee LEZ is shown in Figure 4.7 A list of all roads which form part of the zone, as required by the Transport (Scotland) Act 2019 is included in Appendix D of the NLEF Stage 2 Report.

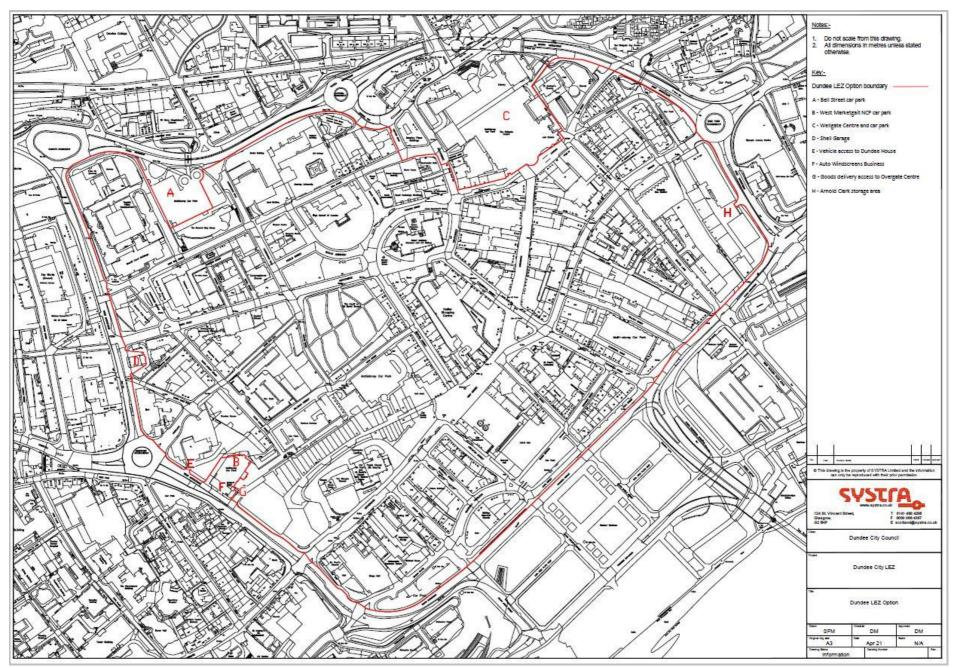


Figure 2.2: Dundee LEZ Option Area

2.6.3 The <u>Low Emission Zones (Emission Standards, Exemptions and Enforcement) (Scotland)</u>
Regulations 2021 sets the emission standards for entry to the LEZ without penalty and allows DCC to define which vehicle types are to be restricted from entering the LEZ area.

It is proposed that the final Dundee LEZ Option applies to all vehicles types as specified in Regulation 2 of the Low Emission Zones (Emission Standards, Exemptions and Enforcement) (Scotland) Regulations 2021, excluding the national LEZ exemptions listed in Regulation 3.

- 2.6.4 The LEZ emission standards for Dundee LEZ are therefore:
 - Euro VI emission standards for buses, coaches and heavy good vehicles with diesel engines, with retrofitted vehicles to this standard also being acceptable (Euro VI vehicle registrations from 2013)
 - Minibuses, large vans, taxis and cars are set at the Euro 6 for diesel vehicles and Euro 4 for petrol vehicles (Euro 6 diesel vehicle registrations in 2015, Euro 4 petrol vehicles in 2006).
- 2.6.5 The Transport (Scotland) Act 2019 requires a LEZ to specify a grace period before penalty enforcement of the scheme.

It is proposed that the grace period for Dundee's LEZ expires in May 2024 for all vehicle types and for residents and non-residents of the zone.

- 2.6.6 Section 8 of the Transport (Scotland) Act 2019 enables the enforcement of LEZ schemes. The LEZ will be enforced through Automatic Number Plate Recognition (ANPR) cameras with the LEZ Regulations Schedule 6 detailing the approved devices.
- 2.6.7 ANPR camera enforcement is currently subject to funding decisions from Transport Scotland and procurement procedures with suppliers. The exact number and location of ANPR cameras is therefore not concluded and will be confirmed in the final NLEF Stage 2 Report and submission to Scottish Ministers.
- 2.6.8 In line with <u>Section 18</u> of the Transport (Scotland) Act 2019, it is anticipated that the LEZ will be enforced at all times. <u>Section 17</u> of the Act does allow for DCC to apply time-limited exemptions to enforcement should it be required, for example for road closures and diversion routes.

2.7 Consultation and Engagement on Dundee's LEZ

2.7.1 The development of Dundee's LEZ has been informed and shaped by public and stakeholder engagement from the outset. The consultation outcomes are used to inform the IIA, in particular the likely behavioural response from each IIA group identified in Chapter 3.

Statutory Consultation

- 2.7.2 <u>Section 11</u> of the Transport (Scotland) Act 2019 states that before a local authority submits its final Low Emission Zone (LEZ) proposals to Scottish Ministers for approval, it must consult with:
 - the Scottish Environment Protection Agency,

- NatureScot
- Historic Environment Scotland,
- o such persons as the authority considers represent the interests of
 - i. the road haulage industry,
 - ii. the bus and coach industry,
 - iii. the taxi and private hire car industry,
 - iv. local businesses, and
 - v. drivers, likely to be affected by the proposal,
- o such persons as are specified by the Scottish Ministers in regulations
 - i. neighbouring local authorities
 - ii. the Regional Transport Partnership (Tactran)
 - iii. the local Health Board
- o such other persons as the authority considers appropriate
- 2.7.3 In line with The Act 2019, Dundee City Council (DCC) launched an eight-week statutory consultation from 14th June 2021 to 9th August 2021 on its proposed LEZ scheme for the city, as agreed at the Community Safety and Public Protection Committee on 7th June 2021.
- 2.7.4 The statutory consultation period consisted of the following elements:
 - Letter correspondence to statutory consultees advising of LEZ proposals
 - Stakeholder workshops
 - Online survey seeking views on the proposed LEZ option
 - O Information flyer delivered to residents and businesses in proposed LEZ area
- 2.7.5 Table 2.4 lists the stakeholders contacted directly by DCC and shows those that have provided a written submission in response.

Table 2.4: List of Stakeholder contacted by DCC and record of response

Stakeholder Type	Organisation	Response Received
Bus and coach industry	Moffatt & Williamson	
Bus and coach industry	Stagecoach East Scotland	Yes
Bus and coach industry	Xplore Dundee	Yes
Bus and coach industry	Stagecoach Citylink Coaches	Yes
National Body	Historic Environment Scotland	Yes
National Body	SEPA	
National Body	NatureScot	Yes
Neighbouring Local Authority	Angus Council	
Neighbouring Local Authority	Fife Council	Yes
Neighbouring Local Authority	Perth & Kinross Council	
Local Health Board	NHS Tayside	Yes
Regional Transport Partnership	SESTran	Yes
Regional Transport Partnership	TACTRAN	Yes
Freight Representative	Road Haulage Association	Yes
Freight Representative	Logistics UK	Yes
Local Business	Royal Mail	Yes
Local Business	UPS	Yes
Business Representative	Dundee & Angus Chamber of Commerce	N/A
Business Representative	Eco Stars	N/A
Taxi Operators	DCC Taxi Liaison Group	N/A

2.7.6 Note that Eco Stars, a free national environmental fleet management recognition scheme which operates a local scheme in Dundee, was utilised to send letters to its members from

the local business and freight community. The DCC taxi liaison group sent letters to its members to allow all taxi representatives the opportunity to respond.

- 2.7.7 In addition to the responses noted above, DCC received written submissions from the following individuals and organisations:
 - Asthma UK & British Lung Foundation Scotland
 - Dundee and Angus Green Party
 - Enterprise Holdings
 - Friends of the Earth Tayside
 - O Maggie Chapman, MSP for Scottish Green Party
 - Paths for All
 - RAC Motoring
 - The National Union of Rail, Maritime and Transport Workers (RMT) Dundee Taxi Branch
 - Tayside & Fife Greener Practice
 - Unite Union Taxi Branch
- 2.7.8 SYSTRA and DCC organised seven virtual stakeholder workshops held in June, July and August 2021 during DCC's 8-week statutory consultation period on its LEZ proposals. A summary of the workshop groups and number of attendees is provided in Table 2.5.

Table 2.5 : Dundee LEZ Stakeholder Workshops 2021

Workshop Group	Date	Number of Attendees
Neighbouring authorities & regional transport partners	24/06/2021	20
Bus Operators	01/07/2021	6
Freight Operators	06/07/2021	4
Taxi Trade Representatives	07/07/2021	2
Stobswell Forum	08/07/2021	3
City centre & harbour community council	21/07/2021	4
Green Groups Forum	02/08/2021	4
Business Community	05/08/2021	15
Total No. of Stakeholders	58	

- 2.7.9 Each workshop was scheduled for 1 hour 30 minutes. At all stakeholder workshops, a presentation on the proposals for the LEZ in Dundee, including details on planned operation and enforcement timeline for its introduction, was given by the Dundee LEZ Delivery Group (LEZDG). This was followed by a question and answer session. It should be noted that the sessions were held with representatives of each group or community, with the reach of each session extending beyond the number of attendees listed in Table 2.5.
- 2.7.10 Full written responses and analysis of the submissions and workshop outcomes can be found in the *Dundee Low Emission Zone Engagement Report (SYSTRA, September 2021)* where the statutory consultation has confirmed there is no need for DCC to reconsider any aspect of the LEZ as defined in the *Statement of Scheme Proposal*.

Previous Consultation Period

2.7.11 Prior to the statutory consultation in 2021, a six-week consultation period ran in 2019 seeking to discover the views of stakeholders and members of the public on LEZs in general and specifically the potential options for Dundee that emerged from the Interim

NLEF Stage 2 Report, as noted above. The consultation took the form of an online public survey and face to face workshops with key (and statutory) stakeholders. The outcomes from the consultation period were reported to the Community Safety and Public Protection Committee in February 2020 and summarised here.

- 2.7.12 The online public survey ran for six weeks from 4th October to 19th November 2019 and was administered by DCC. The survey was viewed 1902 times and was completed a total of 1336 times. Most completions (96%) were by individuals and the greatest number of respondents (42%) live and work in Dundee. The survey included questions seeking to discover respondents' views on LEZs in general and specifically the potential options for Dundee that emerged from the Interim NLEF Stage 2 Report with:
 - O 65% of respondents supported the general principle of LEZs and
 - 60% supported the principle of a LEZ for Dundee
 - 64% considered that it should apply to all vehicle types
 - O 35% (the greatest percentage of respondents) favoured the LEZ option that has now been identified as the preferred LEZ Option for Dundee.
- 2.7.13 A range of workshops with key stakeholders were held concurrently with the live public survey dates during October and November 2019. Key stakeholders were also invited to submit a formal written response on their views on the LEZ proposals. The stakeholders represented at the workshops were as follows:
 - Bus industry representatives:
 - Stagecoach East Scotland, Xplore Dundee, Moffat & Williamson and the Confederation of Passenger Transport (CPT)
 - Freight industry representatives:
 - Logistics UK (Freight Transport Association), Road Haulage Association, United
 Parcel Service (UPS), local freight operators
 - The Tayside and Central Regional Transport Partnership (Tactran)
 - O Business community:
 - DDOne, Federation of Small Businesses (FSB) and Dundee & Angus Chamber of Commerce, local businesses
 - O Community Councils:
 - Stobswell Forum, City Centre & Harbour, West End
 - Environmental/interest groups
 - British Lung Foundation, Friends of the Earth Tayside (FoET), Friends of Riverside Nature Park, Scottish Wildlife Trust and Extension Rebellion, Dundee Civic Trust, Dundee Resource & Re-Use Centre
 - Taxi representatives
 - Car park operators (no response)
- 2.7.14 Further analysis of the results can be found in the second interim NLEF Stage 2 Report. The consultation results show there to be support for the introduction of a LEZ in Dundee and specifically the final proposed LEZ area, including restrictions on all vehicles types as specified in the LEZ Regulations.

Focussed Covid-19 Consultation

2.7.15 In response to the Covid-19 pandemic, the national LEZ Leadership Group announced in May 2020 a temporary pause in plans to implement LEZs across Scotland. Plans were formally resumed in August 2020 and a new indicative timescale for the introduction of LEZs was published, that aims to see their introduction between February and May 2022.

- 2.7.16 In light of the difficulties faced by many throughout 2020 and 2021, particularly, in the context of a Dundee city centre LEZ, city businesses and bus operators, DCC were keen to understand the level of support for the introduction of a LEZ in the city post pandemic and gauge the impact the pandemic may have had on businesses and bus operators in preparing for its introduction.
- 2.7.17 Bus operators in the city have been consulted regularly and kept up to date with ongoing proposals for the city's LEZ. Given the importance of bus compliance to the success of any LEZ, the operators were approached in March 2021 and all operators completed a questionnaire on the impact of Covid-19 on investment plans and likely future fleet compliance.
- 2.7.18 A questionnaire was also circulated to approximately 300 city centre businesses and members of the Dundee LEZ Delivery Group attended the Dundee Business Recovery meeting in February 2021 to present the current LEZ proposals and to seek views from the broad range of city businesses in attendance.
- A key outcome from the focused consultation was to inform the length of the grace period. It was recognised that the Covid-19 pandemic has had an unprecedented impact on society, including on the wider environment and the economy. Cognisance of the difficulties faced by many throughout 2020 and 2021, particularly in the context of a Dundee city centre LEZ and its implications for city businesses and bus operators, suggested that a grace period greater than the required minimum was needed and a two year grace period was proposed.

Additional Consultation Resources

2.7.1 The IIA also utilises outcomes from two Transport Scotland facilitated public consultation exercises, <u>Building Scotland's Low Emission Zones</u> and <u>Scotland Low Emission Zone</u> <u>Consultation on Regulations and Guidance 2019-2020</u>.

3. METHODOLOGY AND APPROACH TO IIA

3.1 Introduction

3.1.1 This section sets out the approach (datasets, frameworks, guidance, and methods of analysis) used to identify and assess the impacts of a potential LEZ in Dundee.

3.2 Overall approach

3.2.1 The objective of this report is to present potential impacts arising from the LEZ and use this analysis to support wider assessment of key LEZ decisions. The report uses the NHS Lothian Integrated Impact Assessment (IIA) approach because it is an effective mechanism of meeting requirements of NLEF and the Equality Act 2010 (Specific Duties) (Scotland) 2014. This IIA approach is consistent with Transport Scotland's approach to the IIA for the LEZ Regulations. The approach has also been tailored to reflect relevant supporting guidance for Dundee's LEZ. The assessment was undertaken using datasets, including outputs from transport and air quality modelling, and employed a range of methodologies to conduct analysis to better understand the impacts from a LEZ and recommend mitigations.

3.3 Main guidance – NHS Lothian IIA

- 3.3.1 The NHS Lothian IIA guidance is used to structure the assessment of effects resulting from the implementation of a LEZ in Dundee, as required through the NLEF. The Equality Act 2010 (Specific Duties) (Scotland) 2014, requires public bodies, to assess the impact of applying a proposed new or revised policy or practice where necessary to fulfil the requirements of the Public Sector Equality Duty (PSED) as set out in Section 149 of the Act. In addition, The Fairer Scotland Duty (FSD) places a legal responsibility on public bodies in Scotland to actively consider ('pay due regard' to) how they can reduce inequalities of outcome caused by socio-economic disadvantage, when making strategic decisions. As such, an IIA is an effective mechanism of meeting these legal requirements by considering the needs of different groups and to assess proposals for potential equality impacts to prevent unlawful discrimination.
- 3.3.2 The NHS Lothian IIA guidance informs that when undertaking an IIA, the likely impacts of the policy or proposal on the following groups are assessed:
 - People with protected characteristics (e.g. age, gender, disability, ethnicity, religion);
 - O Those vulnerable to falling into poverty (e.g. unemployed, single parents, homeless people, carers and vulnerable families)
 - Geographical communities (e.g. urban, rural, and business communities)
 - Staff (where applicable)
- 3.3.3 In Chapter 4, the LEZ proposal is therefore assessed by identifying how it differentially impacts on these different population groups.
- 3.3.4 These impacts are organised by the following themes:
 - Equalities and Human Rights;
 - Environmental
 - Economic

- 3.3.5 Chapter 5 presents impacts under defined IIA objectives associated with the aforementioned themes, as shown in Table 3.1. Note, not all IIA objectives listed in the NHS Lothian IIA guidance are relevant to the LEZ and are not included in Table 3.1, as agreed with DCC.
- 3.3.6 In line with the NHS Lothian IIA guidance, the likely impacts arising from the introduction of the LEZ on different population groups has been discussed at the DCC LEZ Delivery Group (a monthly meeting), which consists of the following representatives:
 - Dundee City Council (officers from different departments)
 - Transport Scotland
 - SEPA
 - Neighbouring authorities
 - Regional transport partner
 - NHS Tayside
 - SYSTRA
- 3.3.7 In addition, the development of the LEZ proposals have been informed by these and other interest groups and stakeholders through ongoing consultation, as noted in Chapter 2.

Table 3.1: IIA Objectives

	Table 3.1 : IIA Objectives
IIA Topic Theme	IIA Objective
Equality and	Eliminate discrimination and harassment
Human Rights	Advance equality of opportunity e.g. improve access / quality of services
	Foster good relations within and between people with protected characteristics
	Enable people to have more control of their social/work environment
	Reduce differences in status between different groups of people
	Promote participation, inclusion, dignity and control over decisions
	Protect vulnerable children and Adults
Environment	Environmental Reduce greenhouse gas (GHG) emissions
	Plan for future climate change
	Pollution: air/water/soil/noise
	Protect coastal and inland waters
	Enhance biodiversity
	Encourage resource efficiency (energy, water, materials and minerals)
	Public Safety (e.g. minimise waste generation, infection control,
	accidental injury, fire risk)
	Reduce need to travel and promote sustainable forms of transport
	Improve the physical environment (e.g. housing quality, public space,
	access to and quality of green space)
Economy	Maximise income and/or reduce income inequality
	Help young people into positive destinations
	Support local business
	Help people to access jobs (both paid and unpaid)
	Improve literacy and numeracy
	Improve working conditions, including equal pay
	Improve local employment opportunities
	Improve quality of and access to services

4. IMPACT BY POPULATION GROUPS

4.1 Introduction

- 4.1.1 This chapter describes the different analysis undertaken in the IIA, for each of the identified IIA groups:
 - People with protected characteristics (e.g. age, gender, disability, ethnicity, religion);
 - O Those vulnerable to falling into poverty (e.g. unemployed, single parents, homeless people, carers and vulnerable families)
 - Geographical communities (e.g. urban, rural, and business communities)
 - Staff (where applicable)
- 4.1.2 Several sources of information were utilised to provide a robust view of the likely impacts on different groups following the introduction of the LEZ. The following publicly available information sources were utilised in the IIA for Dundee LEZ:
 - Scotland's Census 2011
 - National Records of Scotland Mid-2020 Small Area Population Estimates for 2011
 Data Zones
 - Scottish Index of Multiple Deprivation (SIMD) 2020
 - Dundee City SIMD2020 Briefing Note
 - National Atmospheric Emissions Inventory (NAEI) 2018
 - O Dundee Citizen Survey 2019
 - Dundee Poverty Profile 2020
 - O <u>Dundee Economic Profile 2019</u>
 - Equality Evidence Finder
 - Nomis Official Labour Market Statistics
 - Sexual Orientation in Scotland 2017
 - Transport Scotland Scottish Transport Statistics 2020
 - Office for National Statistics (Economy)
- 4.1.3 In addition to the publicly available sources above, the IIA utilised information provided by DCC, SEPA and the <u>National Modelling Framework</u> and traffic data and model outputs from the Paramics traffic modelling (undertaken by SYSTRA).
- 4.1.4 It should be noted that many of the available sources of information refer to the pre-Covid-19 and Brexit period (up to 2019).
- 4.1.5 Before specifically focussing on the impacts by each groups (Section ¢), the above data sources have first been used to undertake the following analysis:
 - An overview of Dundee's population
 - The likely number of vehicles impacted by the LEZ
 - O An overview of the city centre economy
 - The predicted improvements to air quality and impact on health and inequalities

4.2 Overview of Dundee's Population Characteristics

4.2.1 Dundee is Scotland's fourth largest city with the most recent estimate of Dundee's population is 149,320 (National Records of Scotland (NRS) 2019 Mid-year population estimate), including approximately 4,500 residents in the LEZ area. Approximately 26,000 residents in Dundee City are aged 65 years and older (ca. 17% of total population), while

in the LEZ area only approximately 500 people (11%) are aged 65 years and older. Dundee City was the only council area in Scotland that experienced a decrease in average median age of its data zones between mid-2009 and mid-2020 (NRS Mid-2020 Small Area Population Estimates).

- 4.2.2 It is estimated that there are approximately 74,000 people in employment in Dundee City (Nomis 2019). While there is no data is available specifically for the number of jobs in the LEZ area itself, the 2011 Census shows that 61% or 1,400 people approximately of those aged over 16 living in a census zone inside or partially inside the LEZ area are economically active (including students).
- 4.2.3 60.3% of commuters in Dundee travel by car (including passenger car pools and taxis). Of the 1,400 economically active population in and around the LEZ area, 56% commute by foot, 13% by bus and 13% drive a car or van (Census 2011). This suggests that the majority of the working population in and around the LEZ area will not be adversely affected by LEZ enforcement when commuting, particularly under the assumption that all bus services will be compliant.
- 4.2.4 That said it is residents of the LEZ area and regular commuters that will be most impacted by the introduction of the LEZ, both positively and negatively. People visiting the city centre for shopping and other activities will also be impacted by the LEZ. In 2018, almost 500,000 overnight visits were recorded in Dundee City, most of them including activities in the city centre (DCC 2019).
- 4.2.5 Whenever possible, the IIA utilised local data specific for the LEZ area or the wider Dundee City area and different geographies have been considered, depending on the source available, as detailed below.

Scotland's Census 2011

4.2.6 The most recent Census data from 2011 was used to understand demographic characteristics of the resident population within the LEZ. Data was retrieved for the boundary shown in Figure 4.1, covering an area future LEZ area.

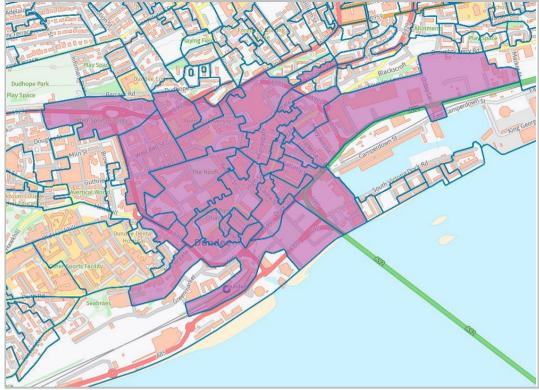


Figure 4.1: Output Areas Census 2011 (Source: Census 2011)

SIMD 2020

- 4.2.7 The Scottish Index of Multiple Deprivation is a relative measure of deprivation across 6,976 small areas (called data zones). If an area is identified as 'deprived', this can relate to people having a low income but it can also mean fewer resources or opportunities. SIMD looks at the extent to which an area is deprived across seven domains: income, employment, education, health, access to services, crime and housing.
- 4.2.8 SIMD 2020 was used to identify potential impacts in relation to the level of deprivation of different areas in the LEZ and Dundee city. Dundee has 188 data zones in total and specific analysis of data zones either fully or partially inside the LEZ area was undertaken to obtain an understanding of the levels of deprivation of the population living in an area representative of the LEZ. The SIMD 2020 data zones used in the IIA are shown by the green markers in Figure 4.2.



Figure 4.2: SIMD 2020 Data Zones fully or partially inside Dundee's LEZ area

- 4.2.9 The Scottish Government uses 20% as a marker for the "Most Deprived" however they also state that those living in areas up to 40% most deprived may also experience difficulties.
- 4.2.10 The SIMD 2020 shows that 54,497 (36.6%) people in Dundee City live in a data zone within the 20% most deprived, with these data zones shown in Figure 4.3. This compares to 53,435 (36%) in SIMD 2016.

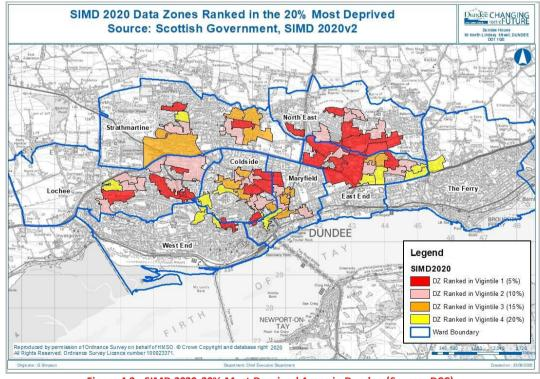


Figure 4.3 : SIMD 2020 20% Most Deprived Areas in Dundee (Source: DCC)

- 4.2.11 The Electoral Ward of Maryfield encompasses the city centre and the proposed LEZ area and contains 8 data zones within the 20% most deprived, an increase of one datazone since 2016.
- 4.2.12 The SIMD 2020 reported that 10,506 children (aged 0-15 years) live within the 20% most deprived data zones, this accounts for 43.8% of children in that age group in Dundee City overall. In Maryfield 802 (36.6%) of children live within the 20% most deprived data zones. The young are a particular group at risk from poor air quality and any improvements in air quality will directly impact on them.
- 4.2.13 The employment domain in the Scottish Index of Multiple Deprivation examines unemployment claimant counts averaged over 12 months, working age incapacity benefit or employment support allowance recipients and working age severe disablement allowance recipients. The SIMD 2020 reported that 35,975 people (36.4%) of the working age population in Dundee City live in a data zone that is ranked in the 20% most deprived in the employment domain, with 4,416 (31.5%) in the Maryfield Ward.
- 4.2.14 The SIMD 2020 reported that 24,291 people or 16.4% of the population in Dundee City are classed as income deprived, with 3,064 (16.5%) located in Maryfield.

4.3 Number of Vehicles Affected by the LEZ

- 4.3.1 A LEZ will restrict vehicle access for non-compliant vehicles to the city centre of Dundee To understand the impact of this restriction on the population, it is important to understand the total number of vehicles likely to be impacted. To ascertain a realistic estimate of the total non-compliant vehicles, data from traffic surveys and the Paramics traffic model was utilised.
- 4.3.2 An Automatic Number Plate Recognition (ANPR) traffic survey was undertaken over a 24-hour period in May 2018 by Transport Scotland on key routes in Dundee city. Data recorded in the survey included information on vehicle type, fuel and Euro standard passing through the survey locations and is considered representative of the local vehicle fleet composition in Dundee and therefore the types of vehicles likely to visit the LEZ in one day. The total number of non-compliant vehicles registered by ANPR cameras in Dundee, is shown by fuel type and Euro standard in Table 4.1. Table 4.2 shows the percentage of each vehicle type and Euro standard captured by the survey. Note, in both tables that compliant vehicles types are represented by grey cells.

Table 4.1: Number of vehicles by fuel and Euro standard registered by ANPR cameras (2018)

Euro Standard	Car (Petrol)	Car (diesel)	LGV (Petrol)	LGV (diesel)	HGV	Bus
Euro 1	49	21	2	10	6	1
Euro 2	403	71	2	22	6	10
Euro 3	2477	1556	19	875	121	48
Euro 4	9901	6833	18	2504	463	65
Euro 5	13477	15359	12	6793	1361	124
Euro 6	11080	12051	2	1533	725	33
Total non- compliant	2929	23840	23	10204	1957	248
Total compliant	34458	12051	32	1533	725	33

Table 4.2: Percentage of vehicles by fuel and Euro standard registered by ANPR cameras (2018)

Euro Standard	Car (Petrol)	Car (diesel)	LGV (Petrol)	LGV (diesel)	HGV	Bus
Euro 1	0.1%	0.1%	3.6%	0.1%	0.2%	0.4%
Euro 2	1.1%	0.2%	3.6%	0.2%	0.2%	3.6%
Euro 3	6.6%	4.3%	34.5%	7.5%	4.5%	17.1%
Euro 4	26.5%	19.0%	32.7%	21.3%	17.3%	23.1%
Euro 5	36.0%	42.8%	21.8%	57.9%	50.7%	44.1%
Euro 6	29.6%	33.6%	3.6%	13.1%	27.0%	11.7%
Total non- compliant	7.8%	66.4%	41.8%	86.9%	72.9%	88.3%
Total compliant	92.2%	33.6%	58.2%	13.1%	27.0%	11.7%

- 4.3.3 The percentages of each vehicle type and Euro standard shown in Table 4.2 were utilised by SEPA for the air quality modelling and in the Paramics traffic modelling undertaken by SYSTRA. Under the assumption that the ANPR survey results are representative of all traffic in Dundee, the ANPR proportions and the outputs from the Paramics traffic models can be used to infer the total number of non-compliant vehicles that enter the LEZ area each day. Using the Dundee City traffic model, the total number of vehicles entering and exiting the LEZ area (Figure 4.7) was calculated and factored to 24 hours (using SEPA's EMIT factor). This was then multiplied by the non-compliant proportions in Table 4.2 to give the total number of non-compliant vehicles to be impacted by the LEZ over a 24 hour period (based on 2018 data), as shown in Table 4.3.
- 4.3.4 It should be noted that the figures presented in Table 4.3 represent only one day and on another day a number of these vehicles will be the same while others will be different (i.e. a driver/vehicle that enters daily and a driver/vehicle that enters once a year). Using the data available, an estimate of the total daily number is presented only, with no data available to allow a more statistically robust estimation of the number of vehicles impacted in total during the lifetime of the LEZ

Table 4.3: Number of non-compliant vehicles entering the LEZ area in 2018

Euro Standard	Car (Petrol)	Car (Diesel)	LGV (Petrol)	LGV (Diesel)	HGV	Bus
Euro 1	10	0	0	0	0	10
Euro 2	80	10	0	0	0	60
Euro 3	500	300	0	90	10	300
Euro 4	-	1300	-	250	30	400
Euro 5	-	3000	-	700	90	800
Total non- compliant	590	4610	0	1040	130	1570

- 4.3.5 The number of non-compliant vehicles entering the LEZ area, as derived from 2018 traffic survey data and subsequent traffic modelling, is shown in Table 4.3. The LEZ in Dundee will be enforced in 2024 and to estimate the total number of non-compliant vehicles in 2024 from the 2018 survey data, vehicle fleet composition projections from the National Atmospheric Emissions Inventory (2018) (NAEI) were utilised. These forecasts could be seen as too optimistic in terms of natural turnover of vehicles and therefore are potentially underestimating the impact of a LEZ. The forecast are UK-wide and perhaps not strictly representative of Dundee's vehicle fleet projections. They also do not take into account factors such as Brexit or the Covid-19 pandemic which potentially negatively impact incomes and therefore reduce the natural turnover of vehicles. However, the expected impact on non-compliant vehicles and drivers outlined below is considered the same in 2018 and 2024 and therefore the analysis is considered to hold true no matter the actual number of non-compliant vehicles in 2024 (i.e. somewhere between 2018 and 2024 figures).
- 4.3.6 The forecast number of vehicles impacted by the LEZ in 2024, based on NAEI forecasts, is shown in Table 4.4.

Table 4.4: Projected number of non-compliant vehicles entering the LEZ area in 2024

Euro Standard	Car (Petrol)	Car (diesel)	LGV (Petrol)	LGV (diesel)	HGV	Bus
Euro 1	0	0	0	0	0	0
Euro 2	0	0	0	0	0	0
Euro 3	0	0	0	10	0	50
Euro 4	-	200	-	50	0	80
Euro 5	-	1300	-	250	10	220
Total non- compliant	0	1500	0	310	10	350

- 4.3.7 While a number of cities in England have introduced Clean Air Zones (CAZ), LEZs in Scotland have yet to be introduced for general traffic to date (Glasgow introduced a phased bus only LEZ in 2018). As such there is little evidence available to inform the likely behavioural response to the introduction of a LEZ in Dundee with its associated penalty charge enforcement. However, the extensive consultation exercises, as detailed in Chapter 2, alongside the existing Dundee road network and proposed LEZ area, do allow for a number of informed assumptions to be made as to the likely response to the introduction of the LEZ and the resultant impacts on drivers of non-compliant vehicles.
- 4.3.8 The NAEI forecasts there to be approximately 1500 non-compliant cars (approximately 12% of all trips) that would still be entering/exiting the inner ring road area on a daily basis in 2024. With the LEZ in place, these vehicles can no longer enter without penalty. The city centre and LEZ area is considered a destination or origin for vehicles and is not a through route for vehicles (i.e. journeys that have a start and end outside the city centre will not route through the LEZ and instead use the inner ring road on the periphery of the LEZ boundary). This is considered true with and without a LEZ in place. The non-compliant cars that will be impacted by the LEZ are assumed to be entering the city centre for a

purpose (e.g. shopping, business, leisure or housing) and without a LEZ these trips would park at a location in the city centre. With the exception of residents, it is assumed that all other trip purposes by non-compliant vehicles would continue but instead of parking inside the LEZ, the drivers would choose to park on the edge of the zone. It is considered unlikely that the introduction of the LEZ will result in owners of non-compliant vehicles upgrading their vehicle (at significant cost) rather than switching to park at one of the car parks on the periphery (at the same cost as current parking). Car park analysis in the NLEF Stage 2 Report showed there to be sufficient parking availability at the multi-story car parks of Bell Street, West Marketgait NCP and Wellgate centre excluded from the final LEZ area alongside the provision of further car parking at Greenmarket and Olympia car parks, with all car parks shown to be within a 10 minute walk to the centre of the city.

- 4.3.9 The above assumption of non-compliant driver behaviour does not hold true for existing "pass-by" trips to city centre businesses. Of the 1500 non-compliant cars there is no data on the number of trips that enter the LEZ area for a short period to access a service (e.g. a shop or café). Such trips, by a non-compliant vehicle, would be expected to be lost if this was their only purpose in visiting the LEZ area, having a negative effect on the incomes of small business. However, it again must be noted that non-compliant cars are expected to make up approximately 12% of all daily trips in the city. A smaller proportion of these would be purely "pass-by" trips and therefore the overall impact is anticipated to be small, relative to the income of each business.
- 4.3.10 As noted in Chapter 2, vehicles for disabled drivers and passengers are exempt from enforcement in Dundee LEZ and therefore any non-compliant vehicles used by this group will be unaffected and can drive and park as they do now. This includes continued access to West Marketgait NCP car park and the shop mobility service located here.
- 4.3.11 Residents of an address registered in the LEZ area are assumed to require the same level of vehicles access to their properties as they do now. Resident parking permits are in operation inside the proposed LEZ area and DCC issued 356 city centre parking permits in year to 31 March 2021. Utilising the NAEI forecasts, in 2024 it is expected that approximately 40 permits issued will be to non-compliant cars. What is not known is the behavioural change from owners of non-compliant vehicles. Those that can afford to do so may choose to upgrade to a compliant vehicle. Those that cannot afford to do so can utilise their existing City Centre permit to park at locations outside the LEZ area (but inside the permit boundary) at no extra cost but with the inconvenience of not being able to access their vehicle directly from their property. As with all owners of non-compliant vehicles, there is the opportunity to utilise funding to assist with obtaining a compliant mode of transport, and this is discussed in Chapter 6.
- 4.3.12 The NAEI forecasts only approximately 10 non-compliant HGVs would enter the city centre area daily in 2024, compared to approximately 130 non-compliant HGVs in 2018. While the forecast may be considered low, almost negligible, this is consistent with information obtained from the stakeholder engagement with freight operators. It was noted that with the proposed enforcement date of 30th May 2024, Euro VI (compliant) vehicles will naturally make up most of the HGV fleet through current replacement cycles and have become "standard" fleet for many operators in and around Dundee. The economic "life" for a HGV is approximately 7 or 8 years, after which they become too expensive to maintain and operate. In 2024, a Euro VI will have been the emission standard for 11 years meaning the majority of HGVs will be of this standard or above and therefore the impact on HGV operators is considered minimal.
- 4.3.13 The NAEI forecasts there to be approximately 350 non-compliant buses operating in the city in 2024. However, the forecasts do of course not account for the introduction of the

LEZ and the two main operators in Dundee, Xplore Dundee (McGill's) and Stagecoach are aware of the requirement to meet the LEZ emission standards by the end of the grace period. Both operators have made significant investment in recent years to upgrade their fleets and the introduction of the LEZ will require further significant investment to ensure their fleets are fully compliant. Both operators have indicated that they expect to meet the required standards for their respective fleets by 2024 but clearly the ongoing investment has been influenced by the LEZ proposals (that have been discussed in detail with them for a number of years). The financial outlay from the operators is offset somewhat by the Bus Emissions Abatement Retrofit (BEAR) programme, discussed in detail in Chapter 6.

- 4.3.14 The NAEI forecasts there to be approximately 310 non-compliant light goods vehicles (LGVs) entering the LEZ each day by 2024. LGVs generally provide a service (e.g. goods delivery to small businesses, delivery service to business and residents) and there will remain demand for this service provision. Larger logistics and courier providers (e.g. UPS who provided response to the consultation) are likely to have the ability to adjust services such that their compliant fleet operates in the LEZ with non-compliant vehicles deployed in areas with no LEZ. LEZ enforcement is more likely to impact smaller businesses who operate a small number of LGVs and don't have the option or ability to switch to a non-compliant vehicle. The LEZ Retrofit Fund provides micro-businesses with funding to replace their LGVs with a LEZ compliant mode of transport and will help lessen the financial burden on LGV drivers.
- 4.3.15 The taxi fleet operating in Dundee is predominately made up of cars, with no black cab or London Hackney type vehicles in operation, which can be eligible for retrofitting to the minimum LEZ emission standards. Taxis (cars) are likely to enter the LEZ area regularly, multiple times a day and like all vehicles will have to be compliant to avoid penalty. There were 714 registered taxi vehicles in Dundee in 2020 (Transport Scotland). As advised by DCC there is no vehicle age limit required to obtain a taxi licence so it is possible that some taxis may be non-compliant in 2024. However, engagement with taxi operators suggest that the majority of taxi operators and drivers lease or purchase their vehicles and are likely to be on a maximum finance/lease contract of 5 to 7 years, therefore projected taxi fleet improvements will ensure most taxis will be compliant by 2024. Those operators and drivers of non-compliant vehicles can possibly make use of the micro-business funding, as detailed in Chapter 6.
- 4.3.16 Utilising NAEI projections, the total number of non-compliant vehicles that would be entering the city centre area can be estimated. With the LEZ in place, drivers of these vehicles will have to adjust their trips, stop making their journey or upgrade their vehicles. As explained above, it is anticipated that cars will generally adjust their journey end point and the cost to comply with the LEZ will be relatively similar to a city without a LEZ. HGVs and taxis are expected to naturally upgrade by 2024 such that the impact is minimal. Bus operators are currently upgrading their fleets in anticipation of the LEZ being introduced in 2024. This significant investment would occur naturally in time but is progressing at a quicker pace with the LEZ time-limited requirements for compliance. The investment by bus operators is offset to some degree with retrofit funding available. LGV users, particularly those driven by individuals or small businesses (rather than larger logistics companies) face the prospect of having to upgrade their vehicles to continue their business needs inside the LEZ. On the whole therefore, the total number of vehicles required to upgrade is anticipated to be small in comparisons to the total number of trips entering the LEZ on a daily basis.

4.4 Dundee city centre businesses and economy

- 4.4.1 To understand the potential impact on the economy and businesses in Dundee from the introduction of the LEZ, it is important to establish the existing economic picture in the city.
- The most recent statistics available from Dundee City Council on local economy refer to the pre-Covid-19 period (up to 2019). Both Brexit and Covid-19 will have had impacts on Dundee's economy, but at this stage it is not possible to measure the impacts of these events. It should be noted the statistics on jobs and employee numbers are not granular enough to provide detailed information on the LEZ area alone and are for the full Dundee City area.
- 4.4.3 The total Gross Value Added (GVA) produced in the Tay Cities Region (numbers not available for LEZ area) in 2018 was £17,116m, an increase of 14.6% in 10 years (ONS).
- 4.4.4 Employee numbers in Dundee increased by 2.7% between 2015 and 2018 with 76,000 employee jobs in the city. In 2019, Dundee's employment rate was 65% and while this was the second lowest employment rate of UK cities, it represented an increase of 0.9% on 2018. Unemployment fell to 5.5% in 2020, reducing from 9.1% in 2016 (DCC).
- 4.4.5 The Dundee City region has approximately 3,300 enterprises located within its boundary, with 83% of them having fewer than 10 employees (Nomis), with the number of enterprises by size in Dundee shown in Table 4.5.

Table 4.5: Number of enterprises by size in Dundee

Size	Micro (0 to 9)	Small (10 to 49)	Medium (50 to 249)	Large (250+)	Total
Number of Companies	2,810	475	75	20	3,380

- 4.4.6 The sectors with the highest employee jobs are:
 - O Human health and social work (17,000 employees)
 - Wholesale and retail (11,000 employees)
 - Education (9,000 employees)
 - Accommodation and food services activities (8,000 employees)
- 4.4.7 The introduction of an LEZ will create an additional cost to businesses that do not use compliant vehicles. Sectors that are most dependent on LGVs such as the construction, wholesale and retail trade, accommodation and foodservice activities, and transportation and storage may be impacted by the requirement to comply with LEZ regulations. There are around 1,380 business in Dundee that fall within these sectors. Figure 4.4 shows the employment size band of such industries in 2020. It is apparent that most of the enterprises have 0 to 49 employees and it is typically this size of company that will have the most difficulty in upgrading their vehicles to become LEZ compliant.

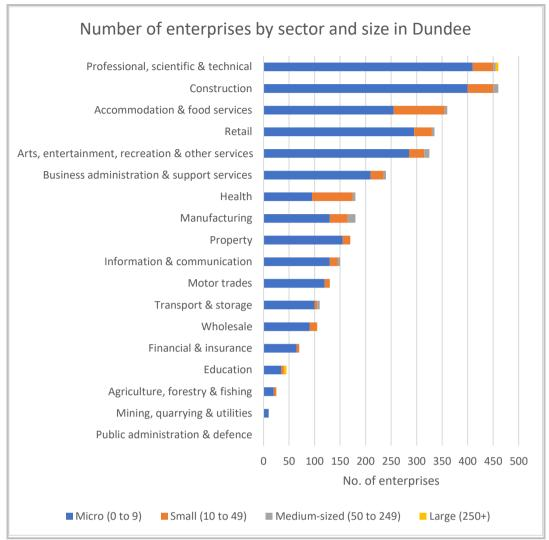


Figure 4.4: Number of Enterprises by sector and size in Dundee (2020 Nomis)

Business and Regulatory Impact Assessment

- 4.4.8 In line with the LEZ Guidance, the proposed LEZ scheme can be subject to a Business and Regulatory Impact Assessment (BRIA), if required. A BRIA is used to assess the cost and benefits to businesses and the third sector of any proposed legislation or regulation, with the goal of using evidence to identify the proposal that best achieves policy objectives while minimising costs and burdens as much as possible.
- 4.4.9 The content and detail in a BRIA is predominately encompassed by this IIA and therefore a BRIA is not undertaken, in line with the approach taken by the other cities introducing a LEZ.

4.5 Anticipated Improvements to Air Quality and the Environment

- 4.5.1 According to <u>Public Health England</u>, poor air quality is the largest environmental risk to public health in the UK, as long-term exposure to air pollution can cause chronic conditions such as cardiovascular and respiratory diseases as well as lung cancer, leading to reduced life expectancy.
- 4.5.2 Although long term exposure to air pollution can affect all members of society, some groups are more vulnerable to the effects of air pollution because of their age (children

and older people are at increased risk), existing medical conditions and/or health determining behaviours. Areas of high deprivation are also associated with poorer air quality and the health impacts of poor air quality compound pre-existing health inequalities.

- 4.5.3 Recent studies (Lee et al. (2019), Willocks et al. (2012)) estimating the health impact of air pollution in Scotland, and the resulting benefits of reducing concentrations in city centres have highlighted the difficulty in measuring the health impacts of improved air quality interventions, such as a LEZ. Lee et al. (2019) found that focusing an air pollution reduction intervention, such as an LEZ, on a city centre where concentrations are highest is likely to have a relatively small positive health impact at the national level, because these areas are largely commercial and hence have small resident populations. Even though these areas will routinely see large numbers of people visiting for both shopping and working, their time spent in the area, especially outdoors, will likely be relatively short.
- 4.5.4 However, the <u>Committee on the Medical Effects of Air Pollutants</u> (COMEAP) has established that short-term exposure to NO₂, and PM₁₀, particularly at high concentrations, is a respiratory irritant that can cause inflammation of the airways leading to, for example, cough, production of mucus and shortness of breath. <u>Public Health England</u> detail epidemiological studies that have also shown associations of outdoor NO₂ with adverse effects on health, including reduced life expectancy.
- 4.5.5 A primary objective of the LEZ is to improve air quality. To understand the benefits of the LEZ to the local population, existing air quality levels and predicted air quality improvements have been assessed throughout the NLEF process, utilising SEPA's National Modelling Framework (NMF) Dundee City Air Quality Model.

Existing Air Quality in Dundee

- 4.5.6 In 2006 DCC declared the whole of the local authority area as an Air Quality Management Area (AQMA) for the NO₂ annual mean objective and published an Air Quality Action Plan (AQAP) in January 2011. Air quality in Dundee is generally good but despite improvements in air quality since the introduction of the AQAP, there remain several locations in the AQMA where exceedances of emissions exist and where the AQS are not being met. The number of exceedances of the NO₂ annual mean objective has decreased from 16 in 2018 to 10 in 2019. The introduction of the LEZ will aim to accelerate the continued improvements to air quality in the city.
- 4.5.7 DCC are required to report on observed air quality in the city on an annual basis and the 2020 Air Quality Annual Progress Report provides the full ratified and adjusted 2019 air quality dataset. Detailed analysis of air quality in Dundee is reported in the NLEF Stage 1 Report (Dundee Low Emission Zone, National Low Emission Framework Stage 1 Report, SYSTRA 2019). In total, there were 11 locations where annual mean concentrations of NO₂ exceed the AQO of 40 μg/m³ (maximum legal limit) and a further 12 sites where annual mean concentrations of NO₂ exceed 36 μg/m³ (within 10% of maximum legal limit) The primary exceedance locations of NO₂ are shown to be on or inside the inner ring road area of the city centre and on the Lochee Road corridor and these are shown in Figure 4.5.

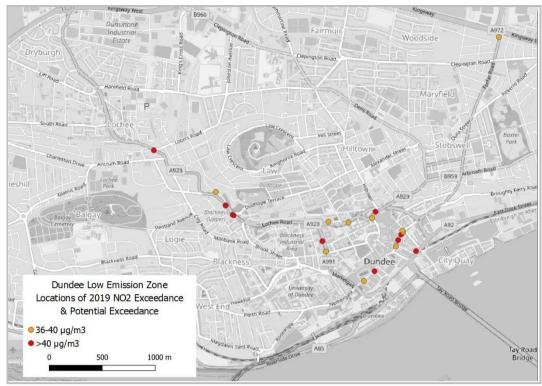


Figure 4.5 : 2019 Annual Mean Concentrations of NO₂ greater than 36 μg/m3

4.5.8 The 2021 Air Quality Annual Progress Report provides the full ratified and adjusted 2020 air quality dataset. This dataset contains observed data captured during the Coivd-19 pandemic and is not considered representative of the yearly trend in pollution levels up to and including 2019. The 2019 dataset has therefore been used in the NLEF appraisal and option development process.

Air Quality Modelling

- Air quality modelling has been undertaken by SEPA through the National Modelling Framework (NMF) in support of the Scottish Government's Cleaner Air for Scotland Strategy (CAFS). CAFS set a commitment to develop a NMF to provide a standardised approach to modelling air quality to support the consideration of LEZs in Scotland. The NMF ensures that the analysis and generation of evidence to support decision-making in the LEZ development process is consistent across all local authorities. Output from the NMF Dundee City Air Quality Model (SEPA) has informed the LEZ option development and appraisal process and ensured the LEZ delivers the expected improvements to air quality.
- 4.5.10 Chapter 5 of the second interim NLEF Stage 2 Report details how the NMF was utilised in the option development process, informing the size and vehicle scope of the LEZ. The conclusions from the initial NMF assessment helped identify the LEZ options for the first round of public and stakeholder consultation and detailed traffic model testing, as outlined in Chapter 2 above.
- 4.5.11 Upon identification of the final preferred LEZ scheme for Dundee, the NMF assessed the preferred scheme to identify the impact of the LEZ on air quality, with full outcomes provided in SEPA's Cleaner Air for Scotland National Modelling Framework Low Emission Zone Dundee Evidence Report (SEPA, September 2021). The key outcomes from the air quality modelling of Dundee's proposed LEZ are:

- Modelling identified that the highest concentrations of annual-average NO₂ occurred in the City Centre where vehicle emissions were dominated by buses, whilst diesel car emissions dominated other key routes around the city.
- Traffic model outputs indicated relatively low levels of displacement due to the LEZ in operation, with the inner ring road experiencing a small increase in car flow, whilst there are general reductions within the LEZ area.
- Emissions analysis identified that key bus routes inside the LEZ boundary will experience the largest reductions in NO_x emissions by an average of 70%, whilst emissions on Lochee Road will reduce by an average of 20%.
- Air quality model results indicate that existing exceedances inside the LEZ (for the base year of 2017) would all be removed following LEZ implementation.
- Localised exceedances may remain on Dock Street, despite a small decrease in NO₂ concentrations due to the LEZ.
- There is a small decrease in NO₂ concentrations along Lochee Road and Logie Street, including at locations where NO₂ exceedances were observed in 2019.
- The LEZ is expected to lead to substantial reductions in tailpipe emissions of PM10, most notably on bus routes inside the LEZ.
- 4.5.12 The NMF confirms there is a large reduction in emissions and roadside concentration of NO $_2$ inside the LEZ area, where all modelled levels drop below the legal requirement of 40 μ g/m 3 . The predicted changes to NO $_2$ concentrations in Dundee city centre are shown in Figure 4.6 and Figure 4.7.



Figure 4.6: NO2 Concentrations in Dundee city centre without LEZ



Figure 4.7: NO2 Concentrations in Dundee city centre with proposed LEZ

- 4.5.13 The LEZ stops the most polluting vehicles from operating within the city centre of Dundee with the NMF concluding that this will reduce emissions and improve air quality. These improvements to air quality will in turn have a positive effect on health of those who visit the city and in particular those most at risk of respiratory illness including older people/pensioners and children (including unborn children). This improvement to air quality is the most significant positive impact of the LEZ and will have health and wellbeing benefits for residents, workers, and visitors to the city.
- 4.5.14 The NMF also concludes that the LEZ provides improvements to emissions and air quality city-wide as cleaner vehicles travel to/from the LEZ area. This is particularly noticeable on those routes served by buses, where compliance of the bus fleet to enter the LEZ area results in cleaner buses serving the entire city. This impact shows the LEZ to have wider benefits to all of Dundee's population.
- 4.5.15 Lochee Road is a key traffic corridor with existing exceedances in NO $_2$ concentrations (in 2019, pre-Covid-19 traffic levels). NMF emissions analysis has shown that NO $_2$ emissions reduce by approximately 20% on the Lochee Road corridor, resulting in a fall in NO $_2$ of approximately 1.5 to 2 μ g/m $_3$. While this reduction is not enough in itself for NO $_2$ concentrations to fall below to 40 μ g/m $_3$ (of 2019 levels), it does represent an improvement to air quality. The potential for future NO $_2$ exceedances along Lochee Road will depend partly on the extent to which traffic levels return to pre-COVID levels and the planned improvement works to the corridor.
- 4.5.16 The NMF also examined the predicted changes to PM10 emissions resulting from the introduction of the LEZ. Particulate matter (PM) is a generic term used to describe a complex mixture of solid and liquid particles of varying size, shape, and composition. According to Public Health England, there is an extensive body of evidence that long-term exposure to PM increases mortality and morbidity from cardiovascular and respiratory diseases. Outdoor air pollution, particularly PM, has also been classified by the International Agency for Research on Cancer (IARC) as carcinogenic to humans (a Group 1 carcinogen) and a cause of lung cancer. The NMF concludes there are large reductions in PM10 tailpipe emissions as a result of implementing the LEZ with the largest reductions occurring inside the LEZ. While the NMF has not predicted the resulting reductions in

concentrations of PM_{10} , it is clear that any reduction in PM_{10} will bring health improvements to those regularly exposed and again in particular those vulnerable to the effects of poor air quality.

4.6 Differential Impacts by Population Groups

4.6.1 Using the sources of information and the analysis of the available data identified above, the impact of the proposed LEZ on the different IIA affected groups outlined in the IIA Guidance is undertaken below in Table 4.6.

Table 4.6: Impacts by Population Group

Туре	Evidence Used				
People with protec	People with protected characteristics				
Older people and people in their middle years	Dundee's population is generally comparable to the rest of Scotland. In Dundee City, 17% of people is aged 65 years or older, compared to the 19% of the whole country. However, median age of the city population is getting younger and the Maryfield Ward (containing the LEZ) has a lower share of over 65s, with 13% aged 65 or over Older people (residents and visitors) and people in their middle years will benefit from the reduction in emissions and the improved air quality in the city centre following the introduction of the LEZ, particularly those suffering with respiratory illnesses.				
Young people and children	9% of residents in Maryfield Ward are aged below 16 years old. Young people and children are one of the categories that will benefit differentially from the air quality improvement that the LEZ will bring, particularly those with respiratory illnesses. This benefit will be perceived not only by residents, but also by young people and children visiting the city centre, e.g. students, pupils attending the High School of Dundee within the LEZ, and nursery children				
Men (including trans men), Women (including trans women) and Non-binary people (Include issues relating to pregnancy and maternity including same sex parents)	Health benefits related to improved air quality are applicable to all people living, working, or visiting the LEZ particularly those who suffer from respiratory illnesses.				
Minority ethnic people (includes Gypsy/Travellers, migrant workers, non-English speakers)	According to Census 2011 data, within the LEZ, 15% of people identify as non-white, with the largest communities identifying as Asian, Asian Scottish, or Asian British. Some minority ethnic people, particularly non-English speakers, may struggle to be aware of the introduction of the LEZ. If they travel within the city centre with a non-compliant vehicle, they may incur fines and subsequently face financial issues. Awareness campaigns with ethic groups should form part of the mitigation, discussed in later chapters.				

The equality evidence finder provides data at national level and suggests the minority ethnic groups are more likely to be in poverty compared to white-British. For example, 31% of 'Asian or Asian British' ethnic groups were in relative poverty before housing costs compared to 16% of 'White - British' people. This may limit their ability to comply with the LEZ requirements. Disabled people 26% of respondents to the Dundee Citizen Survey 2019 said that they (or (includes physical someone in their household) had a long-term illness, health problem or disability, learning disability which limits their daily activities or the work they can do, disability, sensory increased from 18% in 2016 to 2018. According to Census 2011 data, 9% impairment, longof respondents living in the LEZ residents (either with partial or full term medical census area inside the LEZ) had a disability limiting their day-to-day conditions, mental activities. health problems) DCC has issued blue badges to 6,035 people in Dundee (about 4% of the population). No detailed information is available on their home locations. In line with the LEZ Regulations, there is expected to be a limited direct impact from the introduction of the LEZ on blue badge holders or owners of vehicles for disable people, as these user categories will be exempt from the LEZ requirements. Disabled people are also entitled to free bus travel in Scotland. Impacts experienced by those providing care support for vulnerable people may adversely affect those receiving care, for example, if the cost of care is increased. Carers who own a non-compliant vehicle and cannot afford to upgrade it may have to increase the cost or reduce the quantity of the care they provide, to offset the charge, where this is not paid by their employer. Refugees and The Scottish Refugee Council Dundee Office is located within the LEZ asylum seekers boundary. Refugees and asylum seekers are likely to have very low income levels and will be negatively impacted if any vehicles that they have access to are non-compliant. Private vehicle ownership of this specific population group is likely to be significantly lower than for the population as a whole and this will reduce the impact on this group. People with There are several locations for religious congregation and places of different religions worship in the city centre. These include: St. Andrews Parish Church, or beliefs (includes Central Baptist Church, Dundee Congregational Church, Mosaic Church, people with no Meadowside St Paul's Church, Christ Apostolic Church House of Dundee. Dundee Central Mosque, Dundee Islamic Society, Dundee Synagogue religion or belief) and Guru Nanak Gurdwara and other places of worship are located outside the LEZ area. People relying on non-compliant cars and that are not able to change their vehicle may find it more difficult to access these locations, with the potential for negative impacts on their wellbeing. It is noted however that, these vehicles would pay for parking before the LEZ and will still have the opportunity to park on the periphery of the LEZ area.

Lesbian, gay,	Local data on sexual orientation are not available, but at national level,			
bisexual, and	2% of adults identified as Lesbian, Gay, and Bi-sexual and Other, 3% do			
heterosexual	not know or refused to answer It is unknown if people of non-			
people	heterosexual orientation are potentially more likely to use their own			
	cars to go to the city centre due to concerns over their personal security			
	using public transport. Of these, some may be using a non-compliant			
	vehicle. This issue may be relevant particularly for trips done at night-			
	time.			
People who are	No readily identified impacts.			
unmarried,				
married or in a civil				
partnership				
Those vulnerable to	o falling into poverty			
Unemployed	Due to lower income, these groups are less able to upgrade a non-			
	compliant vehicle. They may experience a potentially negative impact			
	on their ability to take up a job within the LEZ if they do not have easy			
	access to affordable public transport or active travel alternatives.			
	Unemployed and people on benefits are less likely to have access to a			
	car, due to low income.			
	The Dundee Citizen Survey 2019 reports 94% of residents had a bus stop			
People on benefits	within a 5-minute walk from their home. Nearly one quarter (23%) of			
	respondents who walk as their main mode of transport said			
	affordability was a barrier and more than one fifth of respondents who			
	receive full welfare benefits (22%) said			
	affordability was a barrier to using public transport.			
	It is noted in the mitigation chapter the availability of funding for those			
	on low income and benefits			
Single parents	Due to a potential lower income, single parents who own a non-			
	compliant vehicle may have difficulties in upgrading it and as a result			
	potentially have reduced access to formal and informal childcare within			
	the LEZ.			
Vulnerable families	Potentially lower access to nurseries and support groups within the LEZ			
e.g. young	(e.g. Dundee Women's Aid office is located in the city centre) if they do			
mothers, people	not have access to a compliant vehicle, public transport, or active travel			
experiencing	alternative.			
domestic abuse,				
children at risk				
Pensioners	The share of older people within the LEZ is lower compared to Dundee			
	City and the Scottish average. Pensioners who own a non-compliant			
	vehicle, may face financial constraints upgrading it. Nevertheless,			
	people over 60 are eligible to receive free bus passes and may have a			
	higher propensity to modal shift. Older people are also less likely to			
	drive every day and less likely to hold a driving license than average			
	(Equality Evidence Finder) and the Dundee Citizen Survey showed			
	younger respondents aged 16-34 were significantly more likely to visit			
	Dundee City Centre more than once a week (35%) or at least once a			
	week (29%) than respondents aged 65 and over (8% and 16%			
	respectively).			

Looked after children and young people Those leaving care	The Dundee City Council Fostering and Adoption Office is located outside the LEZ area however there are a number of non-profit support services inside the LEZ area, such as Home-Start Dundee and Who Cares? Scotland. There is a potential risk of lower access to such services for visitors and staff if they do not have access to a compliant vehicle, public transport, or active travel alternatives.
settings (including children and young people and those with illness)	Care leavers have a higher risk of lower incomes which could hinder them from travelling within the LEZ if they do not have access to public transport or active travel alternatives and are currently using a non-compliant vehicle to access the city centre.
Homeless People	DCCs Homeless Services Unit is based at the East District Housing Office outside the LEZ area. Several non-profit organisations providing support to homeless people, such a Shelter, are located in the LEZ area and homeless people may be indirectly impacted if volunteers do not have access to a compliant vehicle, public transport, or active travel alternatives
Carers (including young carers and carers with protected characteristics)	Carers who own a non-compliant vehicle and cannot afford to upgrade it may have to reduce the quantity or increase the cost of the care they provide to those inside the LEZ
Those involved in the criminal justice system	Dundee Sheriff Court and Justice of the Peace Court is located within the LEZ boundary. There is a potential risk of lower access for visitors and staff if they do not have access to a compliant vehicle, public transport or active travel alternatives. It is noted however that there are several parking options outside the LEZ located close to the court. In addition, there may be a possible issue in relation to the transport of prisoners but no data is available for this.
Those living in the most deprived communities	People living in more deprived communities may be more affected by the introduction of the LEZ as they are likely to have a larger financial challenge in upgrading any non-compliant vehicles that they use. 6 SIMD zones have been identified within the LEZ border (either fully or partially). According to the latest available data (SIMD 2020), one area is in the most deprived decile and two are in the most deprived quintile of the whole country.
	Dundee City is split into 188 SIMD data zones. The SIMD 2020 reported that 54,497 (36.6%) people in Dundee City live in a data zone ranked within the 20% most deprived and that 70 of Dundee City's 188 data zones were ranked in the 20% most deprived in Scotland.
	People living in the most deprived areas are more likely to have a non-compliant vehicle and to have difficulties in upgrading it. However as noted, those that do currently use a non-compliant vehicle to enter the city centre will be able to park on the periphery of the LEZ area.

	I n
People with low	Non-English speakers or people with low literacy/numeracy, may not be
literacy/ numeracy	aware of the introduction of the LEZ. If they travel within the city centre
	with a non-compliant vehicle, they may incur in fines and financial
	issues.
People misusing	Potentially lower access to support groups within the LEZ if they do not
substances	have access to a compliant vehicle, public transport, or active travel
	alternative.
Others e.g.	Abertay University is located inside the LEZ area and the University of
veterans and	Dundee is located immediately outside the LEZ area. Students may see a
students	reduction in access if they rely on a non-compliant vehicle and are
	unable to transfer to active or public transport modes however students
	are less likely to own a car compared to other population groups. The
	number of total students at Abertay University and The University of
	Dundee in the academic year 2017/218 was approximately 4,000 and
	15,000 respectively. This number includes 600 and 2,000 non-UK
	domiciled students, that are even less likely to own a car.
	Veteran support services (e.g. The Scottish Veterans Housing
	Association and Veterans First Point) are located outside the LEZ and
	access to such services is maintained.
	access to such services is maintained.
Geographical Com	munities
• Rural/ semi-rural	Dundee is a local economic hub for neighbouring populations from Perth
communities	and Kinross Council, Angus Council and Fife Council, as well as the with Dundee City boundary. Those from surrounding rural/semi-rural
• Urban	communities may regularly visit the city for leisure, work or study. These
communities	communities may be adversely affected by the LEZ due to being forced
	to upgrade due to lack of viable alternative modes of transport caused
Coastal	by their location. As noted however, it is anticipated that the availability
communities	of parking will be sufficient for non-compliant cars to allow continued
	access to Dundee and current provision of bus services is not expected
Business	to change as a result of the LEZ introduction.
community	
Employees	
• Full-time	Shift workers with a non-compliant vehicle will have less public
	transport alternatives, particularly at night, to commute to/from the
Part-time	LEZ. This will result in potential issues in keeping or finding a job in the
	city centre for specific employee categories (e.g. people working in
Shift workers	nightclubs and bars, receptionists, people working in emergency
	services, cleaners etc). The provision of parking on the periphery of the
	LEZ area may not be perceived as suitable or as safe as parking closer to
	their place of work
	Literi piace of work

5. IMPACT BY IIA OBJECTIVES

5.1 Introduction

5.1.1 This section presents impacts arising from the introduction and operation of the preferred LEZ in Dundee. Table 5.1 details the positive and negative impacts resulting from the introduction of the LEZ on the three IIA objectives of Economy, Environment and Equality and Human Rights. These impacts represent disproportionate effects on various population groups which were identified through direct engagement, examination of survey results, research and analysis of existing datasets (see Chapter 4 for more detail).

Table 5.1 : Summary of IIA Impacts

	Doundary Impact differentiators /			
#	Impact	Description	Differentially affected	Boundary Impact differentiators /
			populations*	Geographical implications
IIA Ob	jective - Equality and	human rights		
1	Positive health	The LEZ will discourage the most polluting vehicles from	Children, pregnant	The city centre has some of the highest air
	impact	operating within the city centre of Dundee. This will	women, disabled	pollution concentrations and is the focussed
		reduce emissions and improve air quality and in turn	people and older	area of the LEZ therefore most benefit will be
		have a positive effect on health of those most at risk of	people/pensioners.	observed in this area. City wide air pollution
		respiratory illness including older people/pensioners and		concentrations also will improve due to the
		children (including unborn children). Modelling has		required compliance of the city bus fleets.
		shown that some benefits will be felt city-wide as		Positive health impacts will be felt by
		cleaner vehicles travel to/from the LEZ area.		residents, workers and visitors. SEPA's NMF
				modelling concludes that all air quality
		This is the most significant positive impact of the LEZ and		exceedances will fall within legal limits inside
		will have health and wellbeing benefits for residents,		the LEZ area. Levels outside the LEZ area will
		workers, and visitors to the city		also fall (due to improved bus fleets) and it is
				possible planned complimentary traffic
				management proposals will further reduce the
				emissions levels.
*affec		ulation groups mentioned in methodology section		
2	Positive health	The LEZ (and complimentary traffic management	Children, pregnant	It is anticipated that any shift to sustainable
	impact	measures on key corridors in Dundee) may encourage	women, disabled	modes of transport is likely to be city wide,
		some modal shift from cars to public transport and	people and older	particularly on key corridors with improved
		active travel which will have a positive impact on health.	people/pensioners.	bus fleets and/or improved active travel links.
		Any reduction in private car trips will result in further		Active travel uptake may also increase with,
		improvements to air quality		both city wide and inside the LEZ as a result of
				improved air quality

3	Reduction in	Bus operators may increase the price of fares as a result	Unemployed, people on	The effect of bus fare increase would be felt
	access	of the increased costs to their operations arising from	benefits, single parents,	city-wide. NLEF appraisal notes that all bus
		the need to replace or upgrade buses, to ensure	homeless people,	services that operate in the city, enter the LEZ
		compliance with the LEZ regulation. For some bus	carers, part-time	area for part of their routes, therefore all city
		passengers the increase in price may make the journey	workers, students, staff	bus services must be compliant to continue
		unaffordable and result in them foregoing their journey.	vulnerable to falling	operating in the city. It is the nature of the
			into poverty	operators in the city that fare increase would
		will struggle to reallocate their required services which in	, ,	be across all services, not targets on services
		turn will affect their wellbeing/social activity.		that enter the LEZ (as noted, this is all services)
		Mitigation: This effect will not be applicable to holders		
		of free travel passes including older people/pensioners,		
		disabled and subsidised travel; therefore, the effect on		
		most of the affected population will be mitigated.		
4	Reduction in	Bus operators may remove non-profitable routes in	Unemployed, older	Any service reduction has the potential to
	access	response to LEZ related costs to upgrade fleet.	people/pensioners,	impact all areas of the city, depending on the
		Communication with bus operators suggest this to be an	disabled people, carers,	particular routes or areas targets.
		unlikely consequence of the LEZ introduction and more	pregnant women,	
		likely is a time-limited reduction in services when there is	rural/semi-rural	
		an incident or breakdown (with lack of compliant	communities	
		replacement vehicles)		
5	Negative financial	Impacts on non-English speaking residents or visitors of	Low income	This impact may be felt city-wide as people
	impact	the city, potentially due to low awareness of LEZ being in	householders, minority	travel to the city centre
		place. Possibly non-English speaking populations from	ethnic people (including	
		low income households with a non-compliant vehicle	non-English speakers).	
		may enter LEZ by mistake and enter into financial		
		difficulty due to the fine incurred and an inability to pay.		
		Mitigation: Impact could be mitigated by providing clear		
		communications around the LEZ implementation across		
		different media and in a range of languages used by		
		communities in Dundee		

6	Reduction in	The LEZ Regulations indicate that disabled tax class and	Disabled people and	This will primarily impact those services and/or
	access and	Blue Badge holders are exempt from penalty	carers.	care provided in the city centre (LEZ) area.
	quality of care	enforcements of the LEZ and this will lessen the impact		Services and care provided outside the LEZ will
	reduction	on non-compliant vehicles used by this population group.		operate as they do now.
		People with a disability who do not use public transport		
		who own a non-compliant vehicle and cannot afford to		
		upgrade, may choose to forego their journey into the		
		city centre if they do not meet the exemption		
		requirements, adversely affect their opportunity to		
		access services and having a negative impact on their		
		social activity. The LEZ will also impact non-compliant		
		minibuses providing community transport services (care		
		providers, youth groups, school groups, elderly care		
		providers) which may not meet exemption criteria.		
		Any impacts experienced by those providing care support		
		for vulnerable people may also adversely affect those		
		receiving care, for example, if the cost of care is		
		increased. Carers who own a non-compliant vehicle and		
		cannot afford to upgrade may have to reduce the quality		
		and /or quantity of the care they provide. There is a		
		particularly disproportionate impact on unpaid carers of		
		family members, who not only experience a reduction in		
		the care they can offer to others but may also suffer		
		reductions in access for themselves and family members		
		Mitigation: Impact can be mitigated through the		
		hardship fund, retrofitting, exemption for disabled tax		
		class, Blue Badge holders and funding to support transfer		
		of adaptive features onto LEZ compliant cars for those		
		most affected.		

7	Reduction in access	People who use their own cars that are fitted with adaptive features (such as swivel chairs) to access community and leisure facilities within the City Centre may not be able to afford the cost of transferring the adaptive features onto LEZ compliant cars. This in turn potentially can adversely affect their social activity/ day to day activity.	Disabled people and carers.	This will only impact those services and care provided/accessed in the city centre (LEZ) area. Services and care provided outside the LEZ will operate as they do now.
		Mitigation : disabled tax class and blue badge holders exempt from enforcement and this should minimise such an impact		
8	Reduction in provision of services	Community Transport Providers, usually LGV (minibuses), with non-compliant vehicles may shift services to areas outside LEZ. This has the potential to effect older people/pensioners, disabled people and children who are dependent on their service to undertake social activities related travel. However, the funding options available to upgrade their non-compliant fleet and grace period grace periods will mean vehicles 9 years old or newer are likely to be compliant and not face restriction from entering the LEZ.	people/pensioners, children and disabled people.	This will only impact those services and care provided/accessed in the city centre (LEZ) area. Services and care provided outside the LEZ will operate as they do now.
		Mitigation: Any identified source of funding for vehicle upgrades or retrofitting should be clearly communicated to Community Transport Providers: such as the Energy Savings Trust's Scottish Bus Abatement Retrofit Programme and Electric Vehicle Loans. DCC should also engage with Community Transport Providers to effectively communicate LEZ proposals and on potential impact to help them prepare better for the change.		

9	Reduction in	Community groups that engage with children, may use	Young people and	This will only impact those services and care
	access	LGVs (such as minibuses) to transport children for	children	provided/accessed in the city centre (LEZ)
		various activities in city centre and or to access facilities		area. Services and care provided outside the
		in the City Centre. Given the city centre area covered by		LEZ will operate as they do now.
		the LEZ, it is anticipated that such facilities are small in		,
		number. However, there is a potential that activities		
		provided to these groups are restricted or increase in		
		cost until vehicle is changed. However, as noted above,		
		minimum grace periods will mean vehicles 9 years old or		
		newer are likely to be compliant and not face restriction		
		from entering the LEZ		
10	Reduction in	There is a potential for people who currently use their	Minority ethnic people,	City-wide impact on those accessing the city
	access to services	own vehicles to access the city centre for employment	disabled people, Non-	centre
	and employment	or recreation to be negatively affected if they can no	binary, Transgender,	
	opportunities	longer use their private vehicle for access. While	women, those involved	
		switching to public transport may be viable for some it	in the criminal justice	
		will not be for everyone. Some groups may perceive	system, older people.	
		there to be personal security concerns with public		
		transport. As a result, passengers may forego their		
		journey into the City Centre, particularly at night time.		
		Mitigation : The LEZ makes available a number of		
		parking locations on the periphery of the zone and make		
		a viable alternative for many, though not all.		
11	Reduction in	There are several locations for religious congregation	People of different	Only those services located in the LEZ area will
	access to services	and places of worship that are located within the LEZ	religious belief/ faith	be affected
		area. If most of the users live outside of the City Centre		
		and are reliant on cars, their activity may be adversely		
		affected if they have to forego their journey. As noted		
		above however, the availability of parking on the		
		periphery of the zone mitigates this impact somewhat		

12	affordable finance leading to disproportionate negative quality	Cost of replacing a vehicle with a compliant mode of transport will impose a greater burden on older people/pensioner, low income individuals and families for whom a vehicle is necessary due to the disproportionately large amount of income for an unexpected replacement. For example, a single parent may have a decreased earning potential compared to a two parent family. As noted in the IIA analysis, the number of private vehicle owners that will be required to upgrade is considered minimal. **Mitigation: Impact may be mitigated through the Funding opportunities for those on means tested**	Single parents, people on benefits, vulnerable families, older people/pensioners, carers, and students	Mainly impacts those who reside in the city centre LEZ area and cannot afford to replace their vehicle. Those who reside outside the LEZ will have restricted access but unlikely to change vehicle on accessibility grounds only with access to several car parks maintained.
		benefits.		
IIA Object	tive - Environment	and sustainability		
13	Positive effect on air quality	Implementing a LEZ is shown to bring air quality improvements and health & wellbeing improvements particularly those population groups which are most sensitive to poor air quality, notably those suffering from chronic respiratory illness, and young children.	Children, disabled people and pregnant women	Greatest impact inside the LEZ boundary but impacts also felt city-wide as improved bus fleet service full city area.
14	Positive effect on air quality and climatic factors	Air quality modelling has shown the LEZ will reduce pollution (NO2 and PM2.5/PM10) in Dundee and is also therefore likely generate a positive effect on reducing factors contributing to climate change through reduced greenhouse gas emissions	Individuals	As above

15	Positive effect on population and human health	The LEZ may promote sustainable forms of transport via modal shift from cars to buses, shared cars, bicycles or walking, which in turn will have positive impact on air quality. Dependent on what modes people shift to there may be positive effects on the health and well-being of people due to physical activity (cycling/ walking) and exposure to outdoor spaces.	Individuals	It is anticipated that any shift to sustainable modes of transport is likely to be city wide, particularly on key corridors with improved bus fleets and/or improved active travel links. Active travel uptake is also likely to increase with, both city wide and inside the LEZ as a result of improved air quality
16	Environment	Improvements to air quality could directly lead to improvements to physical environment and to places. This is outlined in the accompanying Strategic Environmental Assessment for Dundee	Children, disabled people and pregnant women	Greatest impact inside the LEZ boundary but impacts also felt city-wide as improved bus fleet service full city area, improving air quality along key bus routes
17	Water pollution	The introduction of a LEZ is not likely to significantly affect water.	-	-
18	Soil pollution	The introduction of a LEZ is not likely to significantly affect soil.	-	-
19	Noise Pollution	Reduced traffic flows directly from LEZ restrictions and possibly also caused by modal shift towards public transport and active travel, are likely to lead to a reduction in city centre background noise. Lower noise pollution is anticipated to have health and productivity benefits.	Urban communities, veterans, children and young people (including students)	Impact likely to be felt both inside the LEZ and throughout the city bus networks
20	Protection of Landscape/ Townscape	The introduction of the LEZ is not likely to significantly affect landscape. However, there may be minor improvement to townscape due to reduction in vehicles on the street. Where signage is required this needs to be sensitively located to avoid negative impact on key views and listed building setting.	Urban communities, children and students	Predominately inside the LEZ area

21	Protection of Cultural Heritage	Vehicle emissions contain various pollutants that can damage buildings including carbon dioxide (CO2) and sulphur and nitrogen oxides. The reduction of vehicle traffic in the city centre may help alleviate this problem.	Urban communities	Predominately inside the LEZ area
22	Nature Conservation	The introduction of the LEZ is not likely to significantly affect biodiversity, however there are potential benefits from a reduction in air pollution deposition on habitats through reduced traffic.	Urban communities	Predominately inside the LEZ area
23	Waste creation	A shift towards compliant vehicles may lead to redundant non-compliant vehicles being removed from the fleet. The scrappage of these surplus vehicles may cause environmental harm if not disposed of correctly (e.g. battery disposal).	Children, older people/pensioners and pregnant women	City-wide
24	Transmission of infectious disease	The potential modal shift from private vehicles to public transport could potentially increase disease transmission, particularly with uncertainty around the longevity of the COVID-19 impact. Increased public transport usage could increase the likelihood of transmission, potentially leading to an increase in contagion and a negative effect on city-wide health.	Older people and people in their middle years, those living in the most deprived communities, carers, disabled people, urban communities, minority ethnic people.	City-wide

IIA Objective - Economy				
25	Consumer	A proportion of non-compliant vehicle owners may	Individuals and local	Any welfare or asset loss is likely to be city-
	welfare loss and	upgrade their vehicle although this is expected to be a	economy	wide.
	asset value loss	small number in Dundee. Similarly, there may be some		
		non-compliant vehicles that may be scrapped that		
		otherwise would not have. These activities represent a		
		form of consumer welfare loss or asset value loss. In		
		Dundee, as noted in the IIA analysis the total number of		
		non-compliant vehicles affected is anticipated to be		
		small, relative to those vehicles whose owners change		
		trip journey/destination.		
26	Increased capital	Some vehicle (especially bus, LGV and HGV) have	Lower income	City-wide, though as noted in IIA analysis the
	and operational	relatively long turnover periods. The LEZ may require	community Groups	total number of vehicles being replaced is
	expenditure,	users to change their vehicles earlier than anticipated.	Business communities	anticipated to be relatively low
	impacting upon	The need to purchase compliant vehicles and sell/scrap	Business communities'	
	services provided	their non-compliant vehicle means that the users will	staff	
	and scale of	incur additional financial cost. Given the potential	Urban communities	
	operation.	number of vehicles required to upgrade or alter	Low income groups,	
		behaviours, it is conceivable that some businesses may	Part-time workers	
		be forced to alter operations in order to comply. This		
		could entail reducing services, cutting staff, or reducing		
		training.		
		As noted in the IIA analysis this impact differs depending		
		on the size of business with smaller businesses less likely		
		to be able to replace/redeploy non-compliant vehicles.		
		Mitigation: Micro-businesses can apply for funding		
		through the LEZ Support Fund to assist with the costs of		
		replacing non-compliant vehicles, lessening the financial		
		burden on smaller businesses.		

27	Potential	Increased economic activity for a number of sectors may	Business community	City-wide
	economic activity	occur but again in Dundee this impact may be minimal.		
	increase	Examples include Second hand car traders, vehicle		
		scrappage, vehicle leasing operators, active-travel		
		distributors/repairers, and public transport operators		
		through increased patronage.		
28	Potential	Decreased traffic and cleaner atmosphere may lead to	Business community.	Predominately inside the LEZ area
	economic activity	higher quality of public spaces in the city centre. This	People that work and	
	increase	could lead to more opportunities for business and	visit areas within the	
		tourism to Dundee city centre as more people are	LEZ boundaries, urban	
		attracted to a cleaner, more attractive city space.	communities	
29	Re-distribution of	The cost incurred from entering or operating within the	Business community	Both city centre and city-wide
	business footfall	LEZ may cause changes in consumer travel patterns.	staff, staff vulnerable	
		Penalties implemented as part of the LEZ may deter	to falling into poverty,	
		those outside of the LEZ from entering the city centre,	urban communities,	
		particularly for "pass-by" trips, potentially changing	rural/semi-rural	
		previously established shopping patterns.	communities	
		Consumers may choose to visit a store outside of the		
		LEZ, rather than the store they previously visited inside		
		the LEZ. This will have a negative impact on the footfall		
		of businesses located within the LEZ, potentially causing		
		the relocation of 'footloose' businesses to outside of the		
		LEZ.		
		Mitigation: The final LEZ proposals allow for access to		
		three city centre car parks on the periphery of the LEZ		
		area, within short walking distance to core city centre		
		businesses thereby limiting the impact of changes to		

30	Decreased labour	Decreased access to the city centre due to the LEZ	Business community	Both city centre and city-wide
	market pool	restricting entry to non-compliant cars may cause	and local economy	
		certain members of society (lower income households)		
		to be dissuaded from applying for a job in the city. This		
		may have a negative effect on the size and diversity of		
		the potential workforce in Dundee.		
		Mitigation: As noted, the final LEZ proposals allow for		
		access to three city centre car parks on the periphery of		
		the LEZ area, within short walking distance to core city		
		centre businesses thereby limiting the impact of access		
		to employment. Without a LEZ, the same parking		
		changes would apply .		
31	Increased income	People from low income households who use cars to	Lower income	Both city centre and city-wide
	inequality	visit the city centre for work on a regular basis may face	households, staff	
		financial difficulty to upgrade their vehicle, if they	vulnerable of falling	
		choose to do so. Income inequality may increase as	into poverty, business	
		those on low incomes may take on credit to pay for	community staff	
		vehicle changes that they would not otherwise have		
		purchased. Again, it is noted in the analysis it is likely		
		individuals will adjust their trip patterns rather than		
		purchase new vehicles and in Dundee this impact will		
		likely be low.		
		Mitigation : Any impacts may be mitigated through LEZ		
		Support Fund to help households with low income to		
		afford an upgrade to a compliant vehicle or travel pass.		
		Again, the availability of car parking on the periphery will		
		mitigate against the need for many to upgrade their		

	1			
32	Increased	The development of the retrofitting and Low Emission	Unemployed, young	Both city centre and city-wide
	employment	Vehicle (LEV) industries as a result of the LEZ may create	people, students, shift	
	opportunities	employment opportunities throughout the supply chain.	workers, staff	
		Jobs involving the manufacture, maintenance, and	vulnerable to falling	
		sales/operation of lease or rental vehicles could be	into poverty, business	
		created.	community staff	
33	Travel efficiency	A reduction in general traffic inside the LEZ, as shown in	Business community	Both city centre and city-wide
		the traffic modelling, could impact the efficiency of the	staff, urban	
		public transport network, lessen delays, lower the time	communities	
		taken for buses to complete their routes, and improving		
		the efficiency of travel for both commuters and leisure		
		seekers.		
		Complimentary traffic management measures seek to		
		improve journey time reliability on key routes in the city.		
		This impact is related to other impacts where users		
		experience an changes in travel times due to different		
		modes of travel or origin/destination of their journey.		

6. MITIGATION

6.1 Introduction

6.1.1 Mitigation forms a key part of the overall impact assessment. Properly targeted mitigation measures, such as funding and exemptions can reduce many negative impacts associated with the LEZ introduction and in turn maximise positive impacts. There are many forms of mitigation through both the LEZ implementation and support offered by local councils and Transport Scotland and this is constantly evolving. It therefore should be noted that the mitigation within this section is not exhaustive and may change in the future.

6.2 Exemptions

- 6.2.1 Exemptions for some vehicle categories from the LEZ emission standards are stated in Chapter 2 and set out in the <u>Low Emission Zones (Emission Standards, Exemptions and Enforcement) (Scotland) Regulations 2021</u>. These exemptions are a form of mitigation as they decrease the negative impacts of Dundee's LEZ on emergency services and disabled individuals.
- 6.2.2 DCC have issued 6,035 blue badges for disabled persons up to the end of March 2021 and holders of blue badges will be able to travel into the LEZ area without penalty, no matter their vehicle type standard. The exemption of blue badge holders and those with disabled tax classed vehicles significantly mitigates any potential negative impact the LEZ could have had on this group of the population.

6.3 Funding

6.3.1 Through its 2018 Programme for Government, the Scottish Government committed to help those who will have most difficulty preparing for the introduction of Low Emission Zones in Scotland, including Dundee. Funding is available for qualifying individuals and organisations who may struggle with the introduction of Dundee's LEZ for the financial year 2021/2022. Although it is not certain to what extent funding will continue to be provided and therefore negative effects minimised and positive effects maximised, it is anticipated that some level of funding will be made available until the introduction of the LEZ enforcement in 2024. Funding specifically mitigates the negative impacts caused by issues with upgrade costs and mode shift.

LEZ Support Fund: Households and Businesses

- 6.3.2 £3 million new funding has been made available in 2020/21 through the Low Emission Zone Support Fund to help more individuals and organisations prepare for the introduction of Low Emission Zones in Scotland.
- 6.3.3 From previous rounds of funding, Dundee has been awarded grants worth £25,000 towards households and grants worth £3,000 towards businesses.
- 6.3.4 The Low Emission Zone Support Fund, funded by Transport Scotland and administered by Energy Saving Trust, offers an incentive for low-income households to take older, more polluting vehicles off the road.
- 6.3.5 Grants of up to £3,000 are available to incentivise the disposal of non-compliant vehicles:

- £2,000 is available to eligible households who dispose of their non-compliant vehicle with a Scottish authorised treatment facility. The applicant must live close to a proposed Scottish low emission zone and be in receipt of specific means-tested benefits.
- Travel Better incentives of up to £500 will also be made available for each adult in the household. A maximum of £1,000 per household applies.
- 6.3.6 The Travel Better fund, of which £14,000 has been awarded in Dundee, give funding towards purchasing a new or second hand bike, cargo bike or e-bike, cycle equipment, membership and driving credits for car clubs and cycle hire schemes or multi-trip public transport tickets. Together with the Disposal Grant of £2,500 the funding for households tries to incentivise switching to a more sustainable and active travel mode, where possible. There is no obligation to use the Disposal Grant for a specific purpose and it can be used to fund the purchase of a compliant vehicle.
- 6.3.7 For businesses, the <u>Low Emission Support Fund</u> offers micro businesses and sole traders, with an operating site within 20km of the low emission zones, a £2,500 grant towards the safe disposal of non-compliant vehicles.
- 6.3.8 The LEZ Support Fund, and the grants issued as part of it, incentivises both households and businesses to take older vehicles off the road which do not comply with the LEZ emission standards. Due to its qualifying criteria, it specifically targets those identified in this IIA, households on low incomes and small/medium enterprises, as being disproportionately affected by the LEZ due to decreased ability to meet the LEZ standards.

The Low Emission Zone Retrofit Fund

- 6.3.9 The <u>LEZ Retrofit Fund</u> will provide micro-businesses in Dundee with support to retrofit their existing non-compliant vehicle with Clean Vehicle Retrofit Accreditation Scheme approved solutions, making sure the vehicles meet the minimum proposed emission standards. Grants are available to cover up to 80% of the cost of a retrofit solution, subject to the following terms and conditions:
 - Up to £5,000 per light commercial vehicle and wheelchair accessible taxi installing retrofit exhaust after-treatment systems.
 - Up to £10,000 per wheelchair accessible taxi installing re-powering technology.
 - O Up to £16,000 per heavy goods vehicle or refuse collection vehicle.
- 6.3.10 It is anticipated that the update of the Retrofit Fund will be limited in Dundee due to the existing taxifleet (non-hackney type) and the feedback from HGV drivers that the services is not suitable for their needs. This is confirmed with the previous uptake where no grants have been awarded in Dundee.

Bus Emissions Abatement Retrofit (BEAR) programme

- 6.3.11 This fund aims to fit buses and coaches with Clean Vehicle Retrofit Accreditation Scheme (CVRAS) accredited retrofit technology solutions to support the delivery of LEZ by increasing the number of compliant buses.
- 6.3.12 The Bus Emissions Abatement Retrofit Programme (BEAR) Phases 1, 2 & 3 provided £12.2M funding to support the costs of retrofitting of 762 buses and coaches to Euro VI standard in Scottish Air Quality Management Areas from 2018 to 2021 (Transport Scotland).

BEAR Phase 4 funding of up to £5.7 million is available in the 2021/22 financial year to licensed bus and coach operators, local authorities and community transport operators located in, or operating eligible vehicles based on routes within one of the LEZs in Scotland (and/or one of Scotland's AQMAs).

6.3.13 In Phase 3, covering the year 2020/2021, both Xplore Dundee and Stagecoach received funding from the BEAR scheme. Through consultation with the bus operators it is anticipated that further applications for support will be submitted to allow each operator to meet its requirements for the LEZ in Dundee.

Scottish Ultra-Low Emission Bus Scheme (SULEBS)

- 6.3.14 The Scottish Ultra-Low Emission Bus Scheme (SULEBS) was an evolution of the Scottish Green Bus Fund held each year between 2011 and 2018. SULEBS supported the Scottish Government's net zero targets, its commitment to delivering Low Emission Zones and Scotland's ambitions for transport decarbonisation.
- 6.3.15 It provided support for the purchase of new ultra-low emission buses up to a maximum 75% of the differential costs against diesel buses, depending on their zero emission running capability. Support was also available for the infrastructure for this technology of up to a maximum 75% of the capital cost.
- 6.3.16 The first round of SULEBS ran in August 2020. Over £10.1 million of funding supported four completed bids, for the introduction of 57 ultra-low emission buses, and supporting infrastructure. The second round of SULEBS ran in January/February 2021. Over £40.5 million of funding will support six completed bids, introducing a further 215 ultra-low emission buses, and supporting infrastructure across Scotland.
- 6.3.17 In Dundee, Xplore Dundee were awarded £1,946,727 towards 12 double deck hydrogen buses.
- 6.3.18 Further support for transition to zero emission buses has been offered under the <u>Scottish</u> <u>Zero Emission Bus Challenge Fund</u> (ScotZEB) which opened for bids on 4 August 2021.

7. SUMMARY AND CONCLUSIONS

7.1 Summary of Impacts

7.1.1 This report presents a range of impacts resulting from the proposed implementation of a LEZ and includes direct and indirect impacts affecting individuals and businesses. The magnitude of impact varies according to likelihood of occurrence and the considered mitigations. The following impacts are considered to be of high priority:

Health benefits

A direct impact of the LEZ will be to reduce emissions concentrations through restricting access to the city centre from the most polluting vehicles. A secondary impact may be felt through improved vehicle turnover as a behavioural change to the LEZ, though this is anticipated to be limited in Dundee. Indirect impacts of the LEZ may be the resulting health benefits from a mode shift from private vehicle travel to active travel or public transport modes.

Potential economic costs replacing vehicles

- LGV and bus will be most significantly affected due the requirements of their trips inside the LEZ area
- Private car owners will likely be affected to a lesser degree, primarily due to
 the area covered by the LEZ. It is anticipated that few private car owners that
 currently access the city centre would consider replacing a non-compliant
 vehicle over adjusting their parking/trip habits to utilise a car park on the
 periphery of the zone. This however may result in changes to access, as noted
 below.
- Reduction in the access and provision of goods/services/care
 - Businesses are likely to be impacted as they will face restrictions in how they can operate in a the city centre should they currently utilise a non-compliant vehicle
 - Individuals are given fewer options as they face restrictions to access the good/service/care or the good/service/care is no longer being offered. This will especially affect who are reliant on private vehicle transport but do not have access to finance to achieve compliance or those that use community transport not considered exempt from LEZ enforcement.

O Potential economic activity changes

- Through the changing atmosphere of the city centre, some people and businesses may be more attracted to the area, generating more economic activity.
- The push to compliant vehicles provides new opportunities for retrofitting, vehicle sales/maintenance, vehicle lease operations and car clubs potentially generating economic and employment growth.
- Some sectors and industries that are reliant on vehicles and have a fleet of non-compliant vehicles may be adversely affected by the LEZ and may be forced to reduce or amend operations at a cost impact.

7.2 Conclusions

- 7.2.1 The LEZ has the potential to cause a range of positive and negative impacts, from improving health of society to potentially reducing access to the city centre for those who rely on private vehicle transport. The most significant impact of the LEZ will be the improvement in air quality and the resulting health benefits, benefitting residents, visitors and workers. The LEZ also has a potential positive health impact through encouraging the use of active travel and public transport for certain trips and changing existing travel behaviours.
- 7.2.2 Given the focus of the IIA to look at how certain protected groups are potentially differentially affected, there are instances where the LEZ could disproportionately affect some groups in society. For example, those who have a diminished ability to upgrade to a compliant vehicle due to low income (including people on benefits, single parents, or disabled people). Those on lower incomes may experience reduced access to locations and in turn the goods, services, or employment opportunities available to them. Community transport providers rely on cars and minibuses that may be subject to a LEZ, therefore the services they provide to a range of protected groups (such as youth groups and those receiving care) may be affected.
- 7.2.3 Mitigation can reduce these potential impacts. For example, the recently announced LEZ Mobility Fund, retrofitting schemes, and exemptions outlined in the LEZ regulations all look to reduce any negative impacts of the proposed LEZ scheme. The IIA shows that protected members of society can be impacted by the LEZ in subtle ways that, although small in magnitude relative to the overall health benefits of the LEZ, can be removed or mitigated through considerate decision making at a national and local level.