Proposed Coffee Shop With Drive Through, Associated Parking and Infrastructure

KEY INFORMATION

Ward Lochee

Address

Land to the East of Discovery Centre, Fulton Road, Gourdie Industrial Estate

Applicant

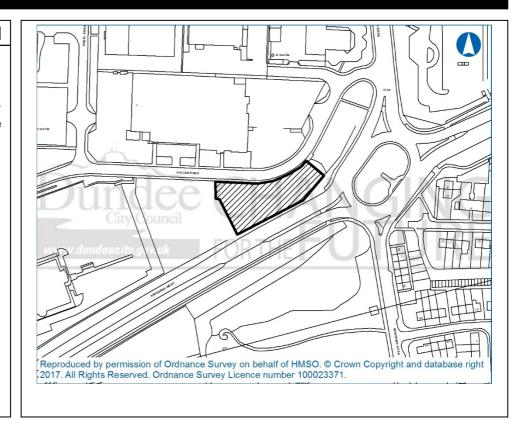
Kilmac (Fulton Road) Ltd Carden Church Carden Place Aberdeen AB10 1UR

Agent

Halliday Fraser Munro Planning Carden Church 6 Carden Place Aberdeen AB10 1UR

Registered 21 Dec 2016

Case Officer C Swankie



SUMMARY OF REPORT

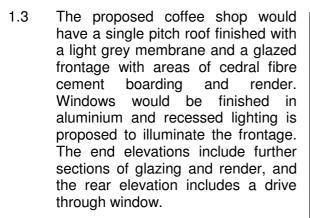
- Planning permission is sought for the erection of a coffee shop with drive through, access road and car park at Wester Gourdie Industrial Estate.
- The proposed coffee shop and drive through within a Principle Economic Development Area would be contrary to Policy 1 (Principle Economic Development Areas) and Policy 4 (Ancillary Services with Economic Development Areas) of the Dundee Local Development Plan.
- The applicant states that the proposal would result in investment and job creation at a site which is not suitable for industrial development.
- The statutory neighbour notification procedure was undertaken; one letter of support was received.
- The application requires to be determined by the Development Management Committee at the request of a local member.
- More details can be found at http://idoxwam.dundeecity.gov.uk/idoxpa-web/simpleSearchResults.do?action=firstPage.

RECOMMENDATION

The proposal fails to satisfy the requirements of the Development Plan. There are no material considerations of sufficient weight that would justify approval of planning permission. Therefore, it is recommended that this application be REFUSED.

1 DESCRIPTION OF PROPOSAL

- 1.1 Planning permission is sought for the erection of a coffee shop with drive through, access road and customer car park.
- 1.2 The proposed coffee shop would have an internal floor area of 193m² and would include a servery, customer seating area and toilets. An office, a washing area and a store room are also proposed. An external seating area is proposed to the south east of the coffee shop and a drive through is to be provided to the south west elevation.



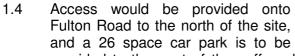


FIGURE 1 – Proposed Layout

Figure 1 – Proposed Layout



provided to the east of the coffee shop. The proposed car park includes provision for 3 disabled bays and 1 electric charging point.

1.5 In accordance with the Council's Scheme of Delegation, this application has been reported to the Council's Development Management Committee at the request of an elected member.

2 SITE DESCRIPTION

2.1 The application site is located immediately north of the A90 Kingsway West, at Myrekirk Roundabout. The site forms part of a triangular area of land to the east of existing NCR offices and to the south of Fulton Road within the Wester Gourdie Industrial Estate. The

level site is open in nature and visible from the Kingsway.

2.2 The surrounding land uses are predominantly industrial and include factories and yards to the north. Other uses include a car sales business opposite the site on Myrekirk Road and a supermarket to the north east. Beyond



Figure 3 – Site Photo

Dundee City Council Development Management Co

the site to the south across the Kingsway are sports pitches and residential areas.

3 POLICY BACKGROUND

3.1 The following plans and policies are considered to be of direct relevance:

TAYPLAN STRATEGIC DEVELOPMENT PLAN 2012-2032

Policy 3: Protecting Tayplans Assets

DUNDEE LOCAL DEVELOPMENT PLAN

Policy 1: Principal Economic Development Areas

Policy 4: Ancillary Services with Economic Development Areas

Policy 7: High Quality Design

Policy 24: Location of New Retail Developments

Policy 28: Public Houses, Restaurants and Hot Food Takeaways Outwith the City Centre

Policy 29: Low and zero carbon technology in new development

Policy 42: Sustainable Drainage Systems

Policy 45: Contaminated Land

Policy 47: Environmental Protection

Policy 54: Active Travel

Policy 55: Accessibility of New Developments

3.2 There are no other plans, policies and non-statutory statements that are considered to be of direct relevance.

4 SITE HISTORY

- 4.1 There is no planning history at this site.
- 4.2 Planning application 16/01047/FULL for the erection of a restaurant with bar and associated living accommodation and car parking on a site immediately to the west is currently pending consideration and is to be determined by Development Management Committee.

5 PUBLIC PARTICIPATION

- 5.1 The statutory neighbour notification procedure has been undertaken. This application was also advertised in the Dundee Evening Telegraph as a departure to the Development Plan.
- 5.2 One letter of support has been received.
- 5.3 Members will already have access to the letter and the matters raised are considered in the Observations section below.

6 CONSULTATIONS

6.1 **The Head of Community Safety and Protection** - has recommended that should permission be granted conditions controlling noise and delivery times are incorporated into the decision notice.

6.2 **Transport Scotland** - has recommended that should permission be granted conditions controlling boundary treatments and site access are incorporated into the decision notice.

7 DETERMINING ISSUES

7.1 Section 25 of the Act provides that an application for planning permission (other than for a national development) shall be determined in accordance with the development plan unless material considerations indicate otherwise.

THE DEVELOPMENT PLAN

The provisions of the development plan relevant to the determination of this application are specified in the Policy Background section above.

TAYPLAN STRATEGIC DEVELOPMENT PLAN

- 7.2 **Policy 3: Protecting Tayplans Assets** requires participating authorities to identify and safeguard at least 5 years supply of employment land within principal settlements to support the growth of the economy and a diverse range of industrial requirements.
- 7.3 The aspirations of Policy 3 are satisfied by Policy 1 (Principal Economic Development Areas) of the Dundee Local Development Plan which safeguards land allocated for principal economic development for uses falling within Classes 4, 5 or 6 of the Town and Country Planning (Use Classes) (Scotland) Order 1997 only.
- 7.4 While the assessment of the proposed development against Policy 1 of the adopted Local Development Plan below concludes that this policy is contravened, the scale of development proposed will not significantly adversely impact on the supply of employment land within Dundee because at present there is an adequate supply of employment land within the City.
- 7.5 The proposed development therefore does not conflict with the requirements of Policy 3.

DUNDEE LOCAL DEVELOPMENT PLAN

- 7.6 **Policy 1: Principal Economic Development Areas** safeguards areas designated as Principal Economic Development Areas for uses falling within Classes 4, 5 and 6 of the Town and Country Planning (Use Classes) (Scotland) Order 1997.
- 7.7 The proposed coffee shop with drive through and retail element is a mixed use Class 1, Class 3 and sui generis development and is therefore contrary to the terms of Policy 1.
- 7.8 The proposal contravenes Policy 1.
- 7.9 **Policy 4: Ancillary Services with Economic Development Areas** supports land uses, such as catering facilities, within Principal Economic Development Areas where the proposals can demonstrate they meet the needs of employees and complement existing business uses.
- 7.10 The proposed development is not considered to be a facility that would be ancillary to the Myrekirk Principal Economic Development Area. The principal elevation of the building would face east towards Kingsway West and Myrekirk Roundabout to maximise its public visibility. Whilst the proposed coffee shop and drive through would serve employees

working within Myrekirk Principal Economic Development Area, the proposal is of a scale and nature (operating 0500 to midnight Monday to Sunday, with 26 space car park) that is clearly aimed towards attracting large numbers of visiting members of the public. This would create a development that would be significantly larger than a facility for just employees and would generate traffic and footfall from the wider area. The terms of Policy 4 does not support facilities of this scale.

- 7.11 The proposal would therefore not be ancillary to the Principal Economic Development Area and does not comply with the terms of Policy 4.
- 7.12 **Policy 7: High Quality Design (of the Dundee Local Development Plan (2014))** seeks that development must contribute positively to the quality of the surrounding built and natural environment, with reference to being safe and accessible. All proposals should consider and respect site topography, complement surroundings and respect the existing street scene.
- 7.13 It is proposed to erect a single storey detached building where the frontage would comprise high level glazing and a covered area for external seating. A delivery area would be provided to the south elevation and drive through to the west.
- 7.14 The scale and massing of the proposed building is acceptable in design terms and would be in keeping with the dispersed nature of development at Wester Gourdie Industrial Estate. Whilst the site is open in nature, the proposals would not appear out of place. The extensive use of glazing to the main frontage is considered to be attractive and the provision of landscaping areas to the south and east boundaries will help to break up the views into and out of the site.
- 7.15 The applicant has provided a Transport Statement and detailed parking layout. The proposal would have no detrimental impact on road and pedestrian safety. Vehicles would be able to access the site from Fulton Road and the proposed 26 parking spaces would be sufficient. Transport Scotland has requested conditions to ensure access to the site is taken from Fulton Road only and that an unclimbable barrier/fence is provided to the south of the site are incorporated into the grant of planning permission should the Committee be minded to approve this application.
- 7.16 Subject to suitable conditions, the proposals meets the requirements of Policy 7.
- 7.17 **Policy 24:** Location of New Retail Developments states new retail developments will only be acceptable where it can be established all of the following four criteria of Policy 24 are met:
 - No suitable site is available in the first instance, within the City Centre or District Centres, then edge of centre and then, Commercial Centres identified in the Local Development Plan.

The applicant has failed to demonstrate that there are no suitable sites available within the City Centre or any district centre to accommodate the proposed Class 1 retail development. There are vacant units in existing identified centres and local shopping parades which are able to accommodate the proposal.

The proposal is contrary to Criterion 1.

Individually or cumulatively it would not prejudice the vitality or viability of the City Centre, District Centres or Commercial Centres.

The proposed development is of a nature and scale that would be capable of drawing people from a wide area, this could impact on the City Centre, District Centres and Commercial Centres. The applicant has failed to demonstrate that the proposed development would not prejudice the vitality or viability of the City Centre, District Centres or Commercial Centres.

The proposal is contrary to Criterion 2.

The proposal would address a deficiency in shopping provision which cannot be met within or on the edge of these centres.

The applicant has failed to provide a retail justification in support of the application. No case has been submitted to justify that there is a deficiency in retail provision in this area. There are a number of similar shops and services to the east and west of the site on the Kingsway which serve the needs of local areas and passing traffic. These include sites at Camperdown Leisure Park, Kingsway West, and other commercial premises including the Filling Station, Gourdie Croft, Subway and the Hotel at the Swallow roundabout. Given the existing provision, there is no deficiency in provision that the proposal would address.

Retail development is required to be of the right type and in the right location to be acceptable. The current proposal would not be acceptable at this location and would not meet a recognised deficiency as this area is already well served by a variety of existing retail stores including service stations and supermarkets.

The proposal is contrary to Criterion 3.

4 The site is readily accessible by modes of transport other than the car.

The site is located adjacent to a bus route which provides frequent services Mondays to Sundays. The site is also within walking distance of housing in the surrounding area.

The proposal complies with Criterion 4 of the policy.

- 7.18 The proposed development fails to comply with all of the criteria set out in Policy 24.
- 7.19 **Policy 28: Public Houses, Restaurants and Hot Food Takeaways Outwith the City Centre** supports public houses, restaurants and hot food takeaways if the proposal is more than 30 meters from existing or proposed housing, where the premises has a gross floor area of up to 150m². If the floor area would be over 150m², a 45 meter separation would be required from the curtilage of the proposal to the facade of any existing or proposed houses. Proposals which do not meet these requirements may be permitted subject to a restriction on opening times and a restriction to cooking methods, imposing the use of a microwave oven or similar.
- 7.20 In this case, the gross floor area of the unit which forms the application site is in excess of 150m². The nearest houses are over 100 metres to the east on Myrekirk Terrace. The proposal therefore meets the requirements of Policy 28 and would not impact upon any existing or proposed housing.
- 7.21 The proposal meets the requirements of Policy 28.

- 7.22 **Policy 29:** Low and Zero Carbon Technology in New Development requires that, for specified developments, carbon emissions will be reduced by defined percentages through the installation and operation of zero-carbon generating technologies.
- 7.23 A Sustainability Statement has been provided by the applicant which details the proposed measures to reduce the carbon footprint of the proposed coffee shop.
- 7.24 The application therefore meets the requirements of Policy 29.
- 7.25 **Policy 42:** Sustainable Drainage Systems requires new development proposals to be accompanied by a Sustainable Drainage scheme at the time of submitting a planning application. This must be supplemented by a Drainage Impact Assessment that shows the impact of a 1 in 200-year rainstorm event. SUDS schemes should be designed accordingly so that if this event occurs, flooding will not be higher than 300mm below floor level.
- 7.26 A flood risk assessment and drainage strategy have been submitted in support of the proposed development. In principle, the proposed drainage system satisfies the requirements of the Council as Flood Authority. However, should the Committee be minded to approve this application, conditions relating to the implementation of the proposed drainage system should be incorporated into the grant of planning permission to ensure that surface water from the development does not drain onto the public road or generate instances of localised flooding.
- 7.27 Subject to conditions, the application meets the requirements of Policy 42.
- 7.28 **Policy 45: Contaminated Land** requires applicants in considering possible contamination of application sites to:
 - a submit the results of site investigations which assess the nature and extent of any contamination which may be present; and
 - b where contamination is found to be present, notify the authority of the remediation measures proposed to render the site fit for its intended use including all receptors.
- 7.29 The applicant has submitted a site investigation and risk assessment to the satisfaction of the Head of Community Safety and Protection. Both reports concluded that ground gas protection measures are required. To ensure the proposed ground gas protection measures are implemented and are successful in dealing with contamination, the Head of Community Safety and Protection has recommended that conditions be incorporated into the grant of planning permission should the Committee be minded to approve this application.
- 7.30 The proposal meets the requirements of Policy 45.
- 7.31 **Policy 47: Environmental Protection** states all new development or an extension to an existing development that would generate noise, vibration or light pollution will be required to demonstrate that it can be accommodated without an unsatisfactory level of disturbance on the surrounding area.
- 7.32 Noise sources include mechanical and electrical services and noise generated by delivery vehicles, which the applicants state would visit the site overnight. The nearest residential property is to the south, although the Kingsway lies between the application site and residential properties.
- 7.33 Restrictions on the maximum level of noise produced by any mechanical and electric services and restriction of delivery times, including loading and unloading of vehicles would

be required to protect residential amenity should the Committee be minded to approve this application.

- 7.34 Subject to suitable conditions, the development would comply with Policy 47.
- 7.35 **Policy 54:** Active Travel and Policy 55: Accessibility of New Developments require all developments to consider ease and safety of pedestrian access and access to public transport over all other modes of transport. Proposals should also comply with Dundee City Council's road standards.
- 7.36 A Transport Statement has been submitted with the application and the findings are accepted. The site is easily accessible from the adjacent trunk road and surrounding roads by car. The site is also located adjacent to a bus route. Whilst the Transport Statement does not identify any nearby cycling infrastructure, Dundee Green Circular walking and cycling route runs to the south of the site along Kingsway West and Myrekirk Road.
- 7.37 The application site is accessible and is in accordance with Policy 54 and Policy 55. However, it is expected that access to the proposed coffee shop/drive through would be predominantly by private car. This is evidenced by the scale of the customer car park that will serve the proposed coffee shop. It should be noted that the proposed coffee shop would be significantly more accessible in a City Centre or District Centre location.
- 7.38 The proposal meets the requirements of Policy 54 and Policy 55.
- 7.39 It is concluded from the foregoing that the proposal does not comply with the provisions of the development plan.

OTHER MATERIAL CONSIDERATIONS

The other material considerations to be taken into account are as follows

A - NATIONAL POLICY AND GUIDANCE

- 7.40 Scottish Planning Policy (SPP) highlights that the overarching aim of achieving sustainable economic growth through the planning system is to achieve the right development in the right place. It is within this context that Members should note that the application site is located within a designated Principal Economic Development Area safeguarded by the adopted Dundee Local Development Plan for uses falling within Classes 4, 5 or 6 of the Town and Country Planning (Use Classes)(Scotland) Order 1997. The approval of this application could prevent the future redevelopment of the vacant site to the east of the application site for business/ industrial uses given the requirement to restrict noise and operating hours so as not to adversely impact on the amenity of the surrounding area. In addition, the construction of the proposal would prevent the development of this prominent site for permissible uses within Classes 4, 5 or 6.
- 7.41 The SPP stipulates that the sequential approach should be used when selecting locations for all retail and commercial leisure uses unless the development plan identifies an exception. The SPP also emphasises that the sequential approach requires flexibility and realism from planning authorities, developers, owners and occupiers to ensure that different types of retail and commercial uses are developed in the most appropriate location. Where development proposals in edge of town centre, commercial centre or out of centre locations are not consistent with the development plan, it is for applicants to demonstrate that more central options have been thoroughly assessed and that the impact on existing centres is acceptable. Members should note that the Council has recently received a planning application for a drive-through on a site at Stack Leisure Park.

- 7.42 The applicant has not provided an assessment of alternative sites. The proposal for a coffee shop and drive through out with an existing centre will generate a greater travel demand than if the proposals were within an existing centre. The proposals also miss an opportunity to increase footfall and enhance the vitality of existing centres.
- 7.43 The Scottish Government's Town Centre First Principle encourages Councils to invest in City Centres and help communities thrive. It states that "centres are a key element of the economic, social and environmental fabric of Scotland's towns; often at the core of community and economic life, offering spaces in which to live, meet and interact, do business, and access facilities and services."
- 7.44 The principle requests that:
 - "Government, local authorities, the wider public sector, businesses and communities put the health of town centres at the heart of proportionate and best value decision making, seeking to deliver the best local outcomes regarding investment and de-investment decisions, alignment of policies, targeting of available resources to priority town centre sites, and encouraging vibrancy, equality and diversity."
- 7.45 The proposed Class 1, Class 3 and sui generis use on an out-of-centre site goes against the Town Centres First Principle and would encourage members of the public from the wider area to visit the site. It would not encourage people to visit the City Centre, District Centres of Commercial Centres in the same way that such a use would if it were located elsewhere.
- 7.46 The proposal does not comply with Scottish Planning Policy 2014 or the Town Centres First approach and is contrary to Policy 24 of the Adopted Local Development Plan.

B - APPLICANT SUPPORTING INFORMATION

- 7.47 A planning statement, transport statement, ground investigations report, flood risk assessment and site history information accompany this application. The contents of the transport statement, ground investigations reports and flood risk assessment have been assessed against the requirements of the Development Plan in the observations section above.
- 7.48 The applicant has advised that they consider the application to be in accordance with Policy 4 of the LDP.
- 7.49 The applicant states the proposed development would not undermine the purpose of the Principal Economic Development Area or adversely impact on the fabric of the surrounding area. Issues in relation to the suitability of the site for a non-industrial use have been discussed in relation to Policy 1 and Policy 4 above. It was concluded that the information put forward does not demonstrate that the proposals will be aimed at meeting the needs of those within the Principal Economic Development Area and would not support further industrial development within Wester Gourdie Industrial Estate.
- 7.50 The statement also puts forward the following in support of the application:

1 Creation of jobs

7.51 The statement makes reference to the potential for a coffee shop to develop this site, and resulting permanent employment both full and part-time, during and post-construction.

- 7.52 Brand practice indicates that employment could total up to 20-30 jobs within the coffee shop. The applicant believes this level of employment would not be achievable through a Class 4, 5, 6 Use on this site.
- 7.53 Response: No specific details of employment including number of permanent or full time posts have been provided. It is not possible to comment on or predict potential employment figures within a Class 4, 5 or 6 use. There is no sufficient evidence to suggest the proposed use would result in a greater number of jobs than a business/industrial use or justify a departure from the requirements of Policy 1 and Policy 4. Furthermore the development of the site for industrial development could support existing industrial uses and job creation at neighbouring businesses within Wester Gourdie Industrial Estate.

2 Employment Land Supply and Site Constraints

- 7.54 The applicant has provided details of available employment land in Dundee. A submitted Feasibility Study and Marketing History report concludes there is an oversupply of industrial and office properties within close proximity to the site providing far better cost effective alternatives to any new potential occupier /end user who is looking to move or expand within Dundee.
- 7.55 The planning statement considers the size and shape of the site means that business / general industrial use is not capable of being accommodated on the site. The site is constrained by the presence of underground sewers and would require a dedicated power supply. The applicant believes it is valid to assume that Class 4, 5 and 6 development would be difficult to deliver on the site, particularly of a scale which would not be rendered unviable by such constraints.
- 7.56 Response: Dundee has a number of long established and well located Principal Economic Development Areas that remain well suited for their purpose and capable of providing future employment opportunities either through their retention, regeneration or modest expansion.
- 7.57 The exact needs of businesses are varied and the technology and processes are constantly evolving. Dundee will need to respond quickly to meet the requirements of evolving sectors such as energy and oil and gas as it competes with other locations to accommodate these new opportunities. To do this Dundee will need a generous and varied supply of land in locations across the city where existing businesses can expand and new businesses can locate. Requirements are likely to be for a variety of uses from business to heavy engineering.
- 7.58 The application site provides a quality environment in a highly visible location that is accessible to both the transport network and workforce. Within Dundee the maintenance of a good range of sites available for development is required to actively assist economic development. It is also necessary to safeguard employment and business land from other development pressures. Existing constraints within the site would not restrict development, subject to re-alignment of underground sewers as presently proposed.
- 7.59 The proposed coffee shop would adversely impact on the variety of size and location of available employment land within the city. Whilst the site has been vacant for a number of years, the proposed use would not meet the requirements of Policy 1 and Policy 4 and existing site constraints would not prohibit a business/industrial development within use class 4, 5 or 6.

3 Previous Approvals

- 7.60 The applicant's agent also makes reference to a previous planning application within Wester Gourdie Industrial Estate for ScotKart (11/0422/FULL) which was supported as a departure to Policy 18 (Principle Economic Development Areas) of the Dundee Local Plan Review 2005 due to the economic benefits of the proposal.
- 7.61 **Response:** There is no concept of binding precedents in the planning system whereby an authority might be obliged to follow the same approach taken in a previous application. Each application must be decided on its own merit.
- 7.62 It is also noted that the application cited by the applicant's supporting statement relates to an existing industrial building and site of a much larger scale. The previously approved development, which has since ceased trading is not considered to have direct relevance to the determination of the current proposals.

C-LETTER OF SUPPORT

- 7.63 One letter of support was received in relation to the proposals, stating the development could bring extra footfall to the area and enhance local amenity through the development of a vacant site.
- 7.64 It is acknowledged that the proposals would provide employment opportunities. However, the proposed coffee shop with drive through would be located within an area designated for uses of an industrial nature. The site is suitable for, and could accommodate development within Use Class 4, 5 or 6. Development of that nature could bring benefits and employment opportunities to the city and provide services to existing businesses at Wester Gourdie Industrial Estate.
- 7.65 It is concluded from the foregoing that the material considerations are not of sufficient weight to support the approval of planning permission.

8 CONCLUSION

8.1 The proposed coffee shop and drive through would be located within a Principal Economic Development Area where only uses within Class 4, 5 and 6 are supported. The proposals would not support the function of the existing Principal Economic Development Area and would have an adverse impact on the variety and quantity of employment land within the City. The proposal would be at odds with The Town Centres First Principle and would not encourage vitality and viability in Dundee's City Centre, District Centres or Commercial Centres.

9 RECOMMENDATION

9.1 It is recommended that consent be REFUSED for the following reason:

REASONS

The development, in proposing a coffee shop and drive through (Class 1, Class 3 and sui generis use) at Wester Gourdie Industrial Estate, is contrary to Policies 1, 4 and 24 of Dundee Local Development Plan. The site is designated as a Principal Economic Development Area where only uses within Class 4, 5 and 6 are supported. The proposed coffee shop and drive through would not support the function of the existing Principal Economic Development Area. The proposal, for an out of centre Class 1 and Class 3 use would not protect the vitality and viability of Dundee's City Centre, District

Centres, and Commercial Centres. There are no material considerations that would justify approval of the application contrary to the approved and adopted Development Plan.